

Zoning Staff Report

Date: November 9, 2021 Case Number: ZC-21-140 Council District: 9

Conditional Use Permit

Case Manager: Beth Knight

Owner / Applicant: DD White Settlement Property, LLC/ Jacob Petrie

Site Location: 3201 White Settlement Road Acreage: 0.50 acres

Request

Proposed Use: Car Wash

Request: From: "E" Neighborhood Commercial

To: Add Conditional Use Permit (CUP) to allow a self-serve carwash facility; site

plan included

Recommendation

Land Use Compatibility: Requested change is not compatible.

Comprehensive Plan Consistency: Requested change is not consistent (Significant Deviation).

Staff Recommendation: Denial

Zoning Commission Recommendation: Approval by a vote of 9-0

Table of Contents

- 1. Project Description and Background
- 2. Surrounding Zoning and Land Uses
- 3. Recent Zoning History
- 4. Public Notification
- 5. Development Impact Analysis
 - a. Land Use Compatibility
 - b. Comprehensive Plan Consistency
 - c. Economic Development Plan

- 6. Area Zoning Map with 300 ft. Notification Area
- 7. Site Plan
- 8. Area Map
- 9. Future Land Use Map
- 10. Aerial Photograph

Project Description and Background

The proposed site is located at the southwest corner of White Settlement Road and Blanch Circle, west of University Drive. The applicant is requesting to add a Conditional Use Permit to allow a self-serve carwash facility; site plan included.

Carwashes are only permitted within commercial zoning districts through the CUP process. The applicant has applied for the (CUP) Conditional Use Permit to allow this use within the "E" district for a drive-thru carwash facility in an approximately 4,300 sq. ft. building. Self-service vacuum spaces are shown in two rows south of the carwash building. Conditional uses are those uses which are generally compatible with the permitted land uses in a given zoning district, but which require individual review of their proposed location, design and configuration, and the imposition of conditions in order to ensure the appropriateness of the use at a particular location.

While a carwash is not permitted in the "E" zoning district by right, allowing one by CUP with a site plan may help mitigate any neighborhood concerns, as well as give options for the CUP to be revoked in the event of code violation convictions. The site is currently vacant land. The nearest residential "C" district lies along the southern property line, with additional multifamily complexes to the south and southwest. Because the site is directly adjacent to a multifamily residential use, the closest residential building is approximately 20 feet away. The car wash dryer faces other commercial uses to the east. Because sound volume does not decrease noticeably until after 300 feet to approximately 60 decibels, the location of the car wash equipment and 14 vacuums are likely to have a detrimental impact on the neighborhood. No noise mitigation measures are shown. The site plan shows less than 2 feet of landscaping area along the southern property line, which does not allow space to add buffering landscaping or a larger setback as a sound mitigation measure.

The general area and the subject site are designated as Mixed Use in the Cultural District Growth Center. Supporting denser mixed-uses is a Trinity Metro bus line that runs immediately to the east along Blanch Circle. Two additional bus routes run approximately ½ mile to the south along W. 7th Street. White Settlement is covered by a Scenic Corridor overlay.

The ½-acre lot size does not have sufficient room to place the car wash building or the vacuum stalls the minimum distance required from a residential use. The small size of the lot does not support an auto-oriented use, as cars are shown to use Blanch Circle, a public street, for maneuvering between the vacuum stalls and the car wash entrance or exit on the private commercial use. Additionally, the dumpster pick-up appears to use Blanch Circle its maneuvering space. The 10-foot setback shown along the eastern side does not allow one car length after the car wash exit, leaving a vehicle partially in the street and approximately 20 feet from the intersection with White Settlement, an arterial street.

Through Ordinance 23609 effective March 29, 2019, the Conditional Use Permit allows for an unlimited time period for the operation of a use unless otherwise approved by the City Council. If a time limit is established for a Conditional Use Permit, the renewal of the CUP shall be considered through the public hearing process and approved by the City Council. A CUP shall expire if no permitting action is taken within six months of approval or cease of the use for six months. A CUP may be revoked through the public hearing process if necessary after convictions of one or more code violations.

Per Section 4.407 (a), the following general rules apply to all conditional uses:

a) Conditional use permits in residential districts shall be limited to those uses designated "CUP" in the Residential District Use Table in Chapter 4, Article 6, Section 4.603.

- b) Approval of a conditional use permit shall authorize only the particular use or category of related uses for which the conditional use permit is issued.
- c) A conditional use shall not be enlarged, extended or otherwise modified unless approved by the City Council or approved administratively as applicable.
- d) The use of property for the purposes described in a conditional use permit shall not commence until a certificate of occupancy has been issued. A certificate of occupancy shall not be issued until all or approvals which may be required by the Codes and Ordinances of the City, including, but not limited to, a Building Permit, a Certificate Of Occupancy and subdivision approval have been satisfied.

Section (d) provides the following Conditional Use Permit factors in consideration of appropriateness of a request:

- a) The proposed use is consistent with the Comprehensive Plan;
- b) The proposed use is compatible with the existing and adjacent uses.
- c) The proposed use meets all supplemental use standards specifically applicable to the use as set forth in Chapter 5;
- d) The proposed use is compatible with and preserves the character and integrity of adjacent development and neighborhoods;
- e) The proposed use is not materially detrimental to the public health, safety, and welfare, or results in material damage or prejudice to other property in the vicinity.

Below is a chart that illustrates the differences between the base E regulation and the proposed CUP.

Requirement	E Standards	Proposed CUP
Building placement	Car wash building required to be 100 feet from a residential district. Vacuums required to be 25 feet from a residential district.	Car wash is less than 75 feet and vacuums are less than 20 feet from a residential district (requires Development Regulation Waivers)
Street setbacks	20-foot front setbacks are required on all non-arterial street sides in E zoning.	Car wash building, vacuum canopies, central vacuum, and dumpster are in eastern setback (requires Development Regulation Waiver)
Solid screening fence	6-ft minimum solid screening fence is required along the southern property line, which abuts a residential district	No screening fence is shown (requires Development Regulation Waiver)
Parking spaces	5 parking spaces are required for each car length in car wash	Less than 4 parking spaces are shown for 4 lengths in carwash (requires Development Regulation Waiver)
Maneuvering space	All vehicular maneuvering is to take place on-site	A public right-of-way is used for maneuvering between car wash uses (requires Development Regulation Waiver)
Rear setback	15-foot rear setbacks are required adjacent to a residential district in E zoning	Dumpster enclosure is less than 15 feet to a residential district (requires Development Regulation Waiver)

Surrounding Zoning and Land Uses

North "E" Neighborhood Commercial / Cemetery

East "F" General Commercial and "PD 174" Planned Development for "E" uses plus automobile sales and

rental / Automobile sales

South "C" Medium Density Multifamily / Multifamily uses

West "E" Neighborhood Commercial / Photography studio and vacant land

Recent Zoning History

ZC-17-170, subject, from E to PD for E uses to add auto storage, approved 10/19/2017.

ZC-18-154, subject, from PD for E uses with auto storage to E, approved 11/14/2018.

Public Notification

300-foot Legal Notifications were mailed on August 23, 2021.

The following organizations were notified: (emailed August 23, 2021)

Organizations Notified		
West 7th Neighborhood Alliance	Westside Alliance	
Casa Blanca HOA	Sixth & Arch Adams HA	
Monticello NA	Crestwood NA	
Linwood NA*	Tarrant Regional Water District	
Streams and Valleys Inc	Trinity Habitat for Humanity	
Cultural District Alliance	Fort Worth ISD	

^{*} This Neighborhood Association is located closest to the subject property.

Development Impact Analysis

Land Use Compatibility

The applicant is proposing a zoning change to add a CUP to allow a carwash facility in the "E" zoning district. Surrounding land uses consist of multifamily complexes to the south with other commercial uses or commercially zoned vacant land in all other directions. The multifamily uses are immediately adjacent to the southern property line.

The site plan as submitted is not in general compliance with the Zoning Ordinance regulations.

1. The car wash building is closer than 100 feet to a residential district, as required in Sec. 5.108. **This item needs a development waiver as shown.** Either add this note in bold or revise the site plan.

- 2. Vacuum stalls are closer than 25 feet to a residential district, as required in Sec. 5.108. **This item needs a development waiver as shown.** Either add this note in bold or revise the site plan.
- 3. 20 parking spaces are required for 4 car lengths in the car wash, instead of 14 parking spaces provided, as required in Sec. 5.108. **This item needs a development waiver as shown.** Either add this note in bold or revise the site plan.
- 4. A 6-ft minimum solid screening fence is required along the southern property line, which abuts a residential district, as required in Sec. 5.108. **This item needs a development waiver as shown,** or add a fence with label and fencing detail provided.
- 5. All non-arterial street setbacks are required to be 20 feet, as per Sec. 4.901. The car wash building, the vacuum canopies, central vacuum, and dumpster enclosure encroach into the eastern setback. **These** items need development waivers as shown. Either add this note in bold or revise the site plan.
- 6. Since adjacent to a residential district, rear yard is required to be 15 feet, as per Sec. 4.901. The dumpster enclosure encroaches into the rear setback. **This item needs a development waiver as shown.** Either add this note in bold or revise the site plan.
- 7. All maneuvering is to be within the property lines, instead of driving on a public street between the vacuum spaces and the car wash entrance/exit, as per Sec. 6.202D. **This item needs a development waiver as shown.** Either add this note in bold or revise the site plan.
- 8. Car wash building length or placement should allow for 1 car length between end of building and eastern property line, so car does not have to stop partially in the street.
- 9. All stacking spaces must be entirely within the property lines, instead of encroaching onto Blanch Circle.
- 10. Garbage truck maneuvering space is to be within the property lines, instead of encroaching onto Blanch Circle.
- 11. How many employees will the facility have and where will they park? All parking spaces are shown under a vacuum canopy.
- 12. Bicycle parking is required, as per Sec. 6.204. **This item needs a development waiver as shown**, or add bicycle parking with label.
- 13. The central vacuum location impedes visibility to cars existing to Blanch Circle.
- 14. Show all easements and setback lines from recorded plat.
- 15. Note the site's land use and zoning, as well as the land use and zoning of the surrounding properties.
- 16. Notes 10 & 16 duplicate each other. Remove note #10.
- 17. Lighting north and south of pay stations needs to be rotated to not face or shine on the adjacent residential property.
- 18. Note that all lighting will conform to Lighting Code.
- 19. Dumpster enclosure solid walls and gate needs to be noted.
- 20. Note project will comply with Sec. 6.301 Landscaping.
- 21. Note project will comply with Sec. 6.302 Urban Forestry.
- 22. Move the project title to be in lower right-hand corner.
- 23. Add the platted legal description to the site plan, instead of the informally subdivided description.
- 24. Update the zoning case number to ZC-21-140.
- 25. Building elevations drawings with heights and materials need to be submitted. Label specific window material, instead of "translucent". Car washes should have durable exterior surfaces, as per Sec. 5.108.
- 26. Include drawings with heights and materials of vacuum canopies and pay station canopy.
- 27. Remove signage from building renderings, and exclude signage on building elevations.

The proposed zoning request **is not compatible** with surrounding land uses due the lack of sound buffering, as well as the small lot size that does not provide sufficient space to implement minimum zoning requirements,

requiring numerous development waivers. The lack of building elevations and materials prevents portions of the car wash supplemental standards to be reviewed.

(Comments made by Platting (Subdivision Ordinance), Transportation/Public Works, Fire, Park & Recreation, and Water Department staff <u>cannot be waived</u> through the Zoning Commission and City Council. Approval of the zoning site plan does not constitute the acceptance of conditions.)

Comprehensive Plan Consistency – Arlington Heights

The 2021 Comprehensive Plan currently designates the subject property as mixed use in the Cultural District Growth Center, where vehicular uses are generally not allowed. The proposed zoning is inconsistent with the land use designations for this area, and conflicts with the following policies of the Comprehensive Plan:

- Accommodate higher density residential and mixed uses in transit-oriented developments, urban villages, and designated mixed-use growth centers.
- Locate multifamily units within walking distance of public transportation, employment, recreation, and/or shopping to increase accessibility and decrease vehicular traffic.
- Promote appropriate infill development of vacant lots, old commercial centers (greyfields), and contaminated sites (brownfields) within developed areas, particularly in the central city.
- Support zoning changes that accommodate multifamily residential development within urban villages, transit-oriented developments (TOD) and designated growth centers.
- Separate incompatible land uses with buffers or transitional uses. Some land uses have attributes such as height, proportion, scale, operational characteristics, traffic generated, or appearance that may not be compatible with the attributes of other uses.
- Promote commercial and urban residential development within the Cultural District and Clear Fork Mixed-Use Growth Centers.
- Encourage urban residential development in appropriate locations to create more walkable, pedestrian-oriented neighborhoods.

Based on a lack of conformance with the future land use map and the policies stated above, the proposed zoning is **not consistent** with the Comprehensive Plan. (Significant Deviation)

Economic Development Plan

The 2021 Economic Development Strategic Plan identified four different results to facilitate the success and growth of Fort Worth:

- 1. High-wage job growth.
- 2. A more sustainable tax base, driven less by residential property valuation and more by commercial and industrial investment.
- 3. An economy that capitalizes on high-growth businesses and the creative individuals who fuel them, targeting specific industry classifications.
- 4. A commitment to "quality of place" throughout the community, including rising home values, new business startups, reduction of blighted areas, and the emergence of walkable corridors with a mixture of residential and commercial developments and related amenities.

This zoning request does not assist in high-wage job growth, is not a targeted high-growth industry, and does not contribute to walkable corridors.

Created: 8/13/2021 11:15:32 AM



Area Zoning Map

DD White Settlement Property, LLC Applicant: Address: 3201 White Settlement Road

Zoning From:

Add Conditional Use Permit for car wash Zoning To:

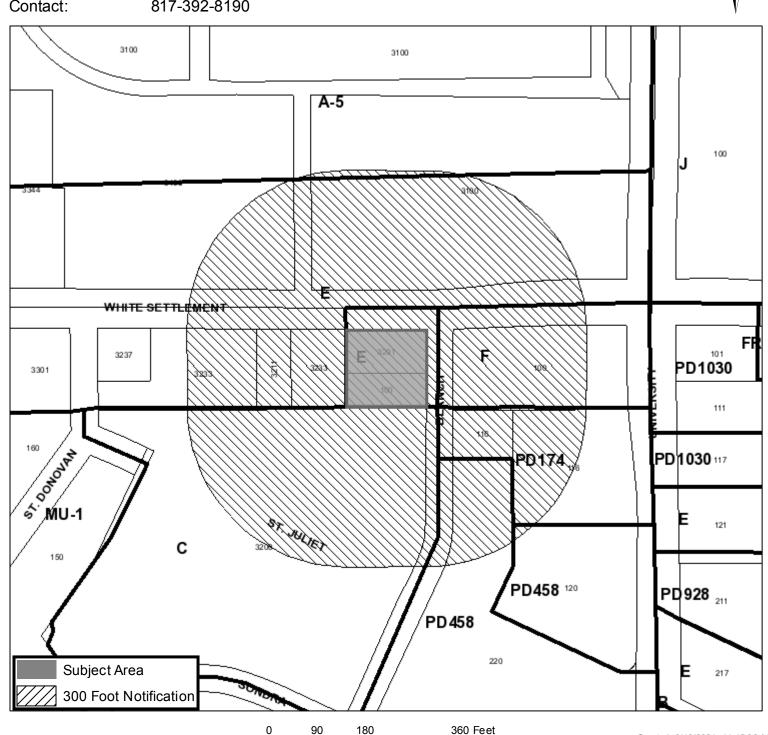
0.50270355 Acres:

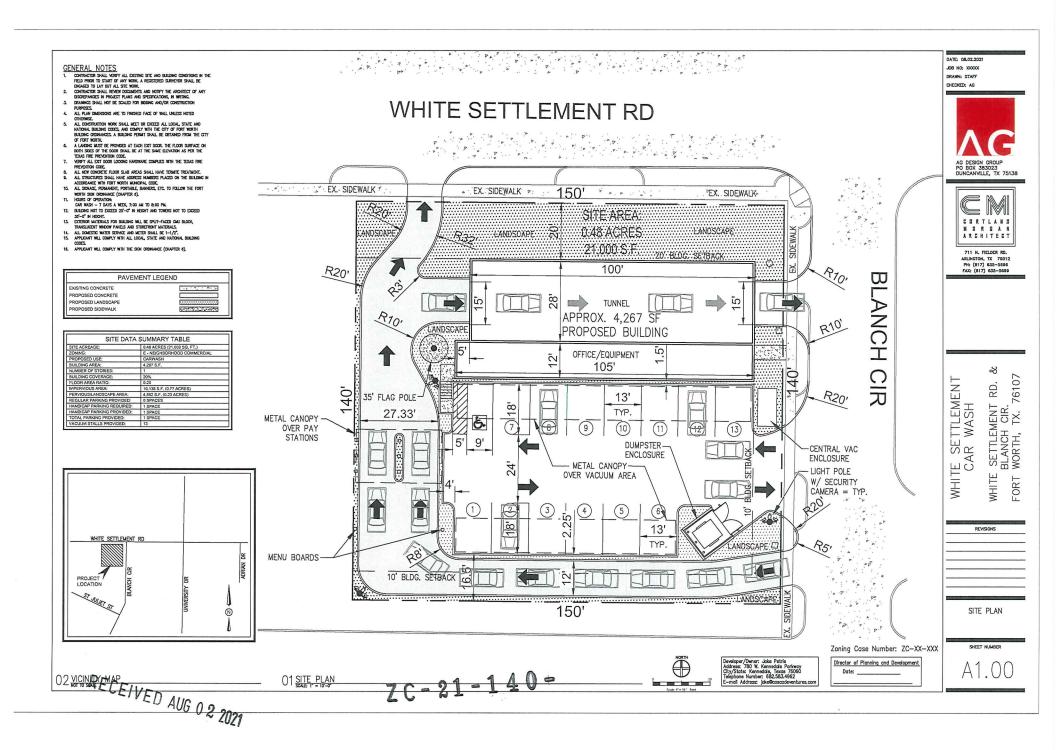
Mapsco: 62W

Arlington Heights Sector/District:

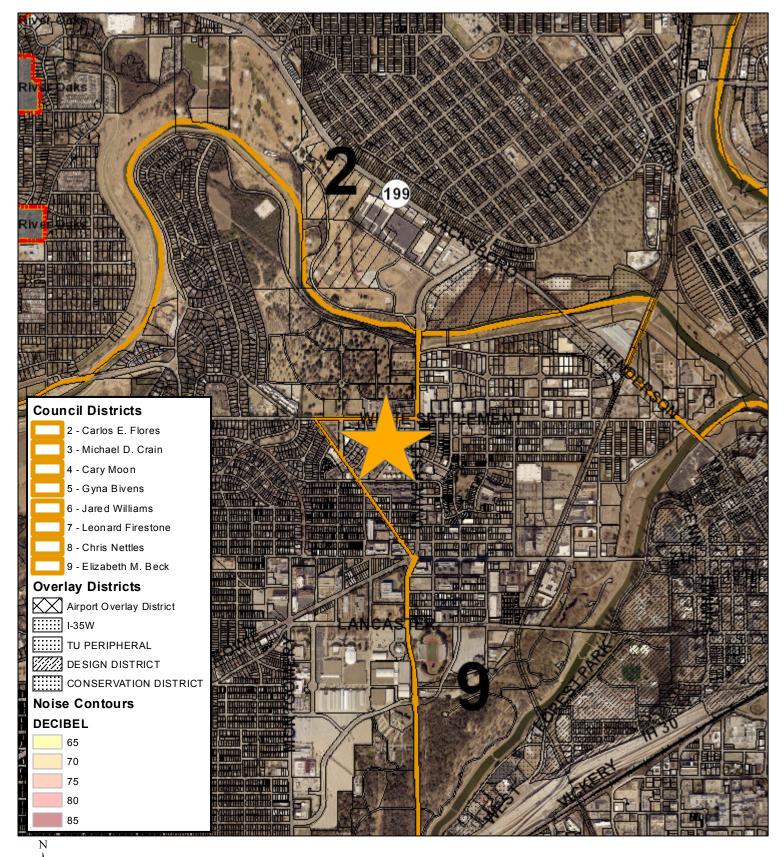
Commission Date: 9/8/2021

817-392-8190 Contact:



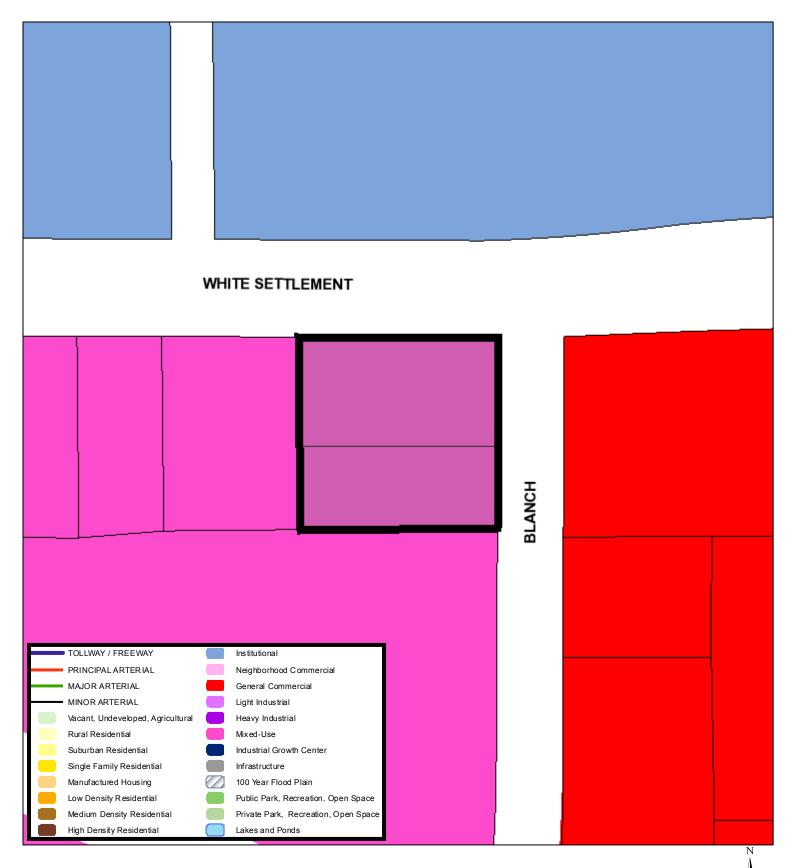








Future Land Use





Aerial Photo Map



