

Zoning Staff Report

Date: October 12, 2021 Case Number: ZC-21-137 Council District: 3

Zoning Map Amendment

Case Manager: Stephen Murray

Owner / Applicant: Chapel Creek Development Co. LLC

Site Location: 10137 First Chapel Drive Acreage: 2.01

Request

Proposed Use: Miniwarehouse

Request: From: "G" Intensive Commercial

To: PD 965 for "G" Intensive Commercial uses plus mini-warehouse with a waiver to 40 ft.

supplemental setback requirement, site plan required

Recommendation

Land Use Compatibility: Requested change is compatible.

Comprehensive Plan Consistency: Requested change is consistent (Technical Inconsistency).

Staff Recommendation: Approval

Zoning Commission Recommendation: Approval by a vote of 9-0

Table of Contents

- 1. Project Description and Background
- 2. Surrounding Zoning and Land Uses
- 3. Recent Zoning History
- 4. Public Notification
- 5. Development Impact Analysis
 - a. Land Use Compatibility
 - b. Comprehensive Plan Consistency

- c. Site Plan Comments
- 6. Area Zoning Map with 300 ft. Notification Area
- 7. Site Plan
- 8. Area Map
- 9. Future Land Use Map

Zoning Staff Report

Project Description and Background

10. Aerial Photograph

The proposed site is located south of Southview Drive near the access road of I-30W. The applicant is proposing a zoning change to PD/G plus mini-warehouse.

The applicant intends to construct a roughly 58,000 sf, one story climate controlled building. The site plan will require a waiver due to the proximity to residential and structures within the 40 ft. supplemental setback on the south side. The applicant intends to construct an 8' masonry wall separating the use and single-family to the south. The proposed expansion will tie into the existing storage units already constructed just west of the site.

Surrounding Zoning and Land Uses

North "G" Intensive Commercial / vacant

East "PD 965" PD/G for all uses in "G" Intensive Commercial plus mini warehouse; site plan included / mini

warehouse

South "A-5" One-Family / single-family

West "G" Intensive Commercial / restaurant, gas station

Recent Zoning History

• ZC-12-127; from "G" Intensive Commercial to PD/G for all uses in "G" Intensive Commercial plus mini warehouse; site plan included

Public Notification

300-foot Legal Notifications were mailed on August 23, 2021. The following organizations were notified: (August 23, 2021)

Organizations Notified	
Westland NA*	Chapin Rd & Alemeda St NA
Chapel Creek NA	Streams And Valleys Inc
Trinity Habitat for Humanity	Fort Worth ISD

^{*} The proposed site is located within this NA.

Development Impact Analysis

Land Use Compatibility

The applicant is proposing a zoning change to PD for 'G' Intensive Commercial uses plus mini-warehouse with a waiver to 40 ft. supplemental setback requirement, site plan required. Surrounding uses vary with mini-warehouses to the west, Sonic and gas station just east, and vacant land to the north.

The proposed site is in close proximity to commercial corridor near the corner of IH-30 and Southview Road. The proposed addition is intended to serve the numerous single-family residences that are located nearby. Mini-warehouses typically have minimal impact to surrounding areas due to their height and appearances, operational characteristics, and traffic generation.

The proposed zoning is compatible with surrounding land uses.

Comprehensive Plan Consistency - Far West

The 2021 Comprehensive Plan designates the subject property as general commercial. The policy below applies to this development.

• Separate incompatible land uses with buffers or transitional uses. Some land uses have attributes such as height, proportion, scale, operational characteristics, traffic generated, or appearance that may not be compatible with the attributes of other uses.

The proposed zoning change request is not consistent (Technical Inconsistency) with the Comprehensive Plan and the policy stated above.

Site Plan Comments

Zoning

- The site plan is in general compliance with the Zoning Ordinance regulations.
- The applicant is requesting a waiver to the 40 ft. supplemental setback
 - o The applicant is providing a roughly 30 ft. supplemental setback

(Comments made by Platting (Subdivision Ordinance), Transportation/Public Works, Fire, Park & Recreation, and Water Department staff <u>cannot be waived</u> through the Zoning Commission and City Council. Approval of the zoning site plan does not constitute the acceptance of conditions.)



Area Zoning Map
Chapel Creek Development Co. LLC Applicant:

Address: 10137 First Chapel Drive

2951

Zoning From:

Amend and expand PD 965 for G uses plus mini-warehouse Zoning To:

10116 10112 10108 10104 10100

2.0136726 Acres:

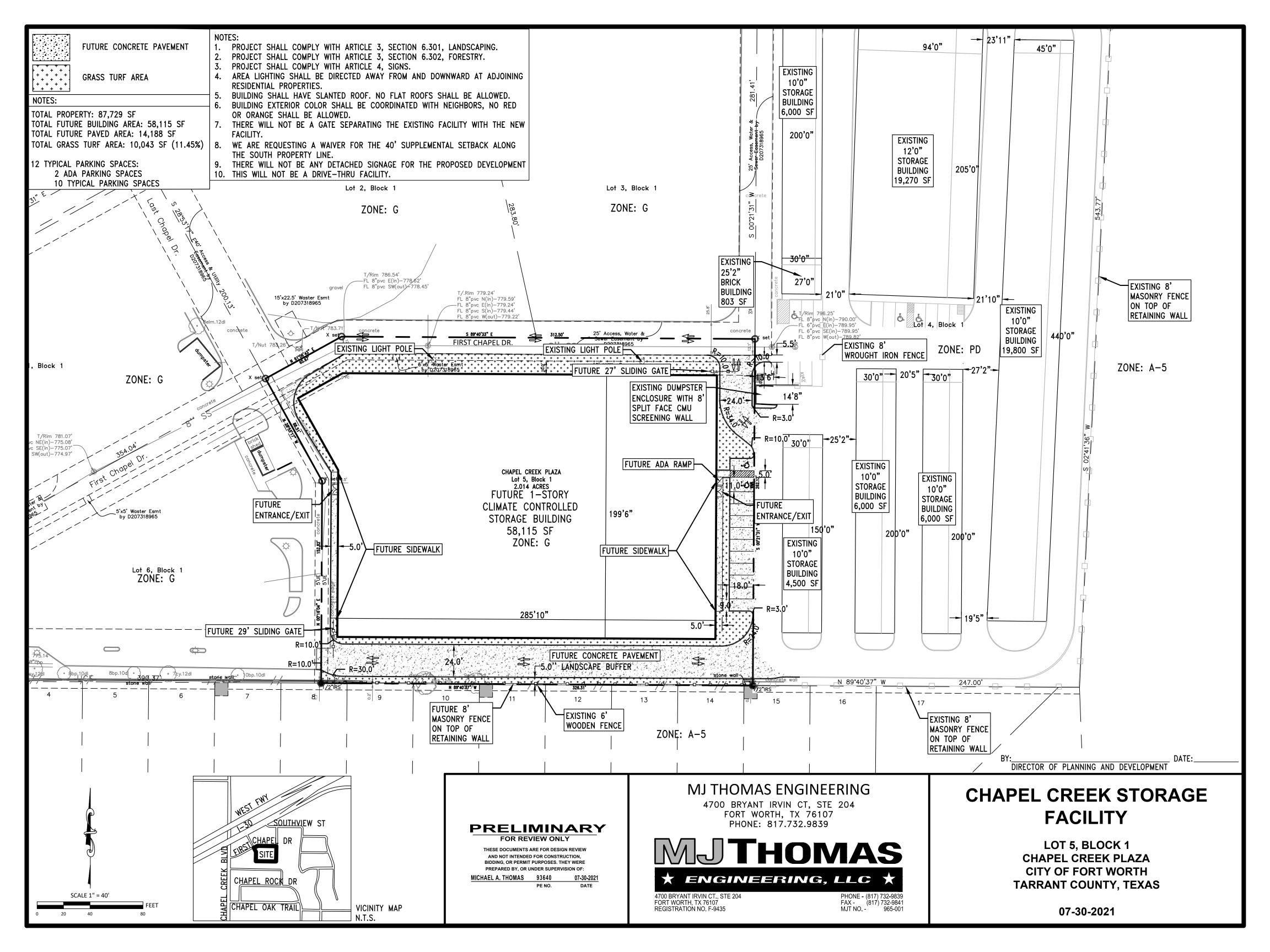
72K Mapsco: Far West Sector/District: Commission Date: 9/8/2021

Contact:

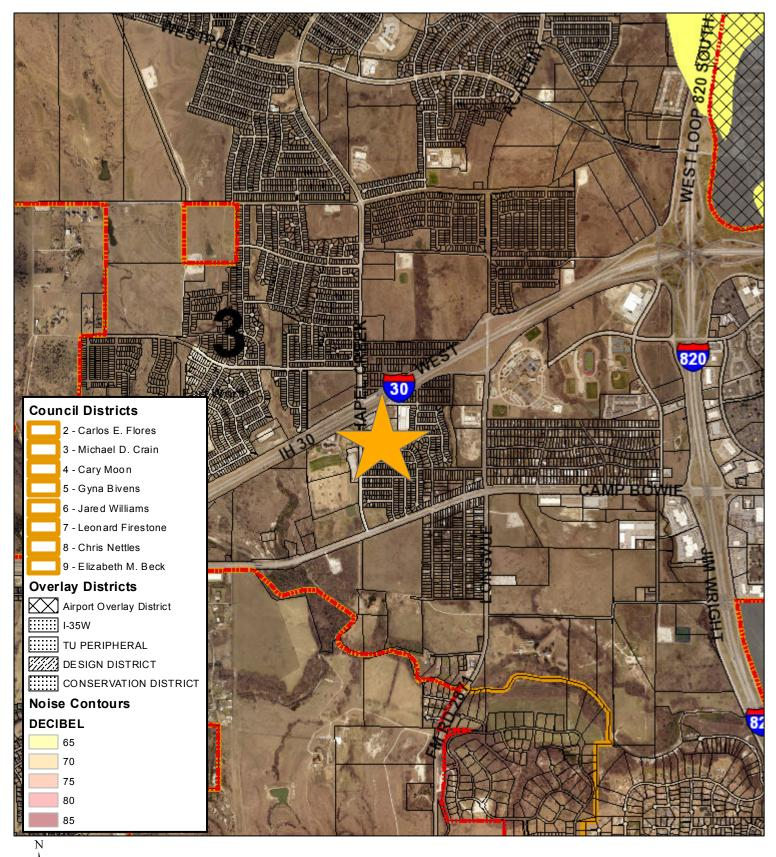
10201





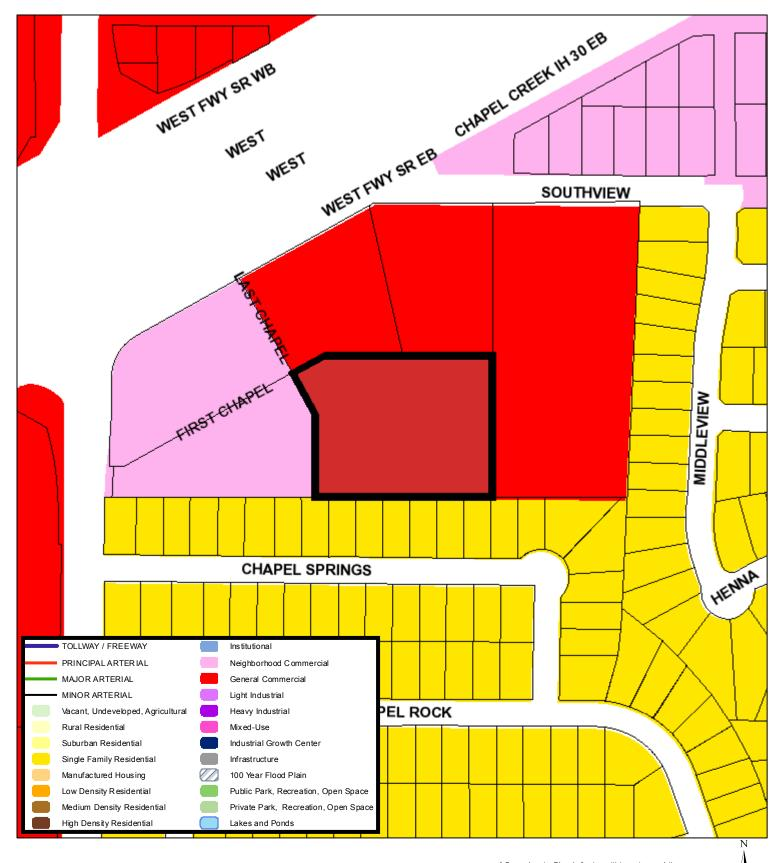








Future Land Use



175

87.5

0

175 Feet



Aerial Photo Map



