No X

No X

Sarah Bergman

Yes



ZONING MAP CHANGE STAFF REPORT

City Council Meeting Date:

Council District:

Continued

Case Manager

Council Initiated

June 22, 2021

Zoning Commission Recommendation:

Approval by a vote of 9-0

Opposition: None submitted **Support:** None submitted

Owner / Applicant: Lynton & Gene Holloway / Charles C. Crook

Site Location: 8605 – 8625 Old Denton Road (odds) Acreage: 9.67 acres

Proposed Use: Behavioral Health Hospital

Request: From: "AG" Agricultural

To: "CF" Community Facilities

Land Use Compatibility: Requested change is compatible.

Comprehensive Plan Consistency: Requested change is consistent.

Staff Recommendation: Approval

Background:

The subject property is located along the west side of North Riverside Drive (Old Denton Road), just north of its intersection with Tarrant Parkway. The site is currently zoned "AG" Agricultural District and is developed with three single-family homes. The applicant is requesting to change the zoning of this property to "CF" Community Facilities to allow development of a new Behavioral Health Hospital.

Surrounding Zoning and Land Uses:

North "E" Neighborhood Commercial / Fort Worth Police Department

East "CF" Community Facilities / Church; "E" Neighborhood Commercial / Assisted Living Facility

South "AG" Agricultural / Vacant

West "G" Intensive Commercial / Medical Offices

Recent Relevant Zoning History: None

Public Notification:

300-foot Legal Notifications were mailed on April 22, 2021.

The following organizations were notified: (emailed April 19, 2021)

o tollowing organizations were notified. (emailed 7 pm 10, 2021)	
Organizations Notified	
North Fort Worth Alliance	Arcadia Park Estates HOA
Manor Hill at Alliance HOA	Heritage HOA
Summerfields NA	Streams And Valleys Inc
Trinity Habitat for Humanity	Keller ISD

Northwest ISD

Subject property is not located within a registered Neighborhood Association.

Development Impact Analysis:

1. Land Use Compatibility

The applicant is requesting to change the zoning of this property from "AG" Agricultural District to "CF" Community Facilities. The majority of surrounding properties are developed as either community facilities or medical-related uses.

The property to the north is developed as a City of Fort Worth Police Station. To the east, across North Riverside Drive, is a church and an Assisted Living & Memory Care facility. There are several medical offices located immediately west of the subject property as well as along both sides of North Tarrant Parkway. Medical City Alliance Hospital is located approximately 800 feet west of this site. Property to the south is vacant, but there are several commercial developments at the intersection of North Riverside Drive and Tarrant Parkway, including a credit union, gas station, restaurant, and auto repair business.

The proposed zoning is compatible with surrounding land uses.

2. <u>Comprehensive Plan Consistency – Far North</u>

The 2021 Comprehensive Plan currently designates the subject property as "Mixed Use" on the Future Land Use Map. This land use category is intended to support a variety of retail, service, office, entertainment, and multifamily type uses. The Comprehensive Plan states that several zoning districts are appropriate for Mixed Use designated areas, including all commercial districts. "Hospital" or "Health Services Facility" is an allowed land use in all of the City's standard commercial and industrial zoning districts, as well as in the "CF" Community Facilities district. Riverside Drive and Tarrant Parkway are both designated as arterial roadways on the City's Master Thoroughfare Plan.

The proposed zoning is consistent with the land use designations for this area, and aligns with the following policies of the Comprehensive Plan:

- Promote fiscally sustainable growth on the periphery of the city by encouraging development adjacent to existing adequate infrastructure and discouraging leapfrog development.
- Promote appropriate commercial, mixed-use, and urban residential development within the Alliance Town Center Growth Center (which the subject property is located within).
 Discourage single-family residential development within this growth center.
- Locate large commercial and institutional uses adjacent to arterial streets, preferably at the intersections of other arterials and highways.

Based on conformance with the policies stated above, the proposed zoning **is consistent** with the Comprehensive Plan.

Attachments:

- Area Zoning Map with 300 ft. Notification Area
- Area Map
- Future Land Use Map
- Aerial Photograph



Area Zoning Map
Lynton & Gene Holloway, Holloway Company

Applicant:

Address: 8605 - 8625 (odds) Old Denton Road

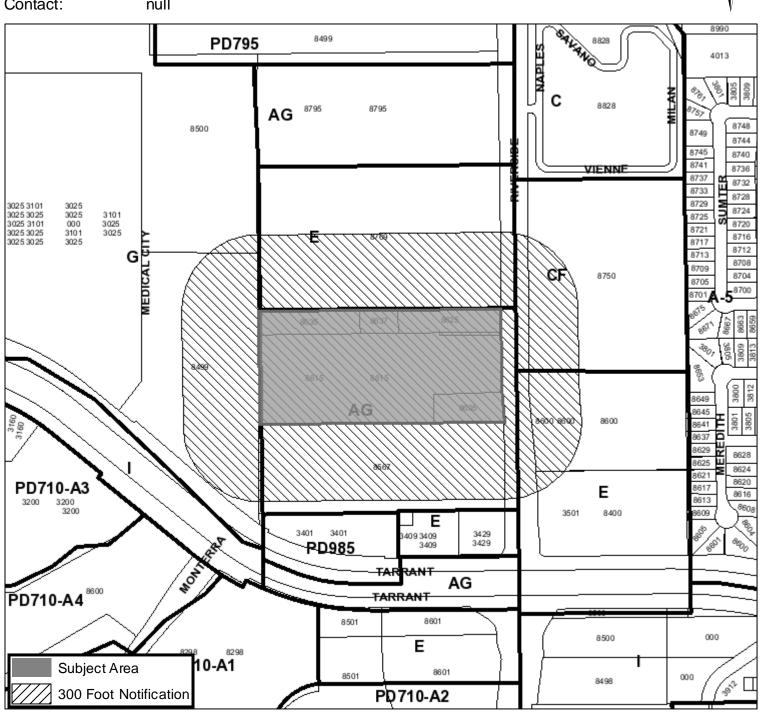
Zoning From: AG CF Zoning To:

9.66568213 Acres:

35C Mapsco:

Far North Sector/District: Commission Date: 5/12/2021

null Contact:

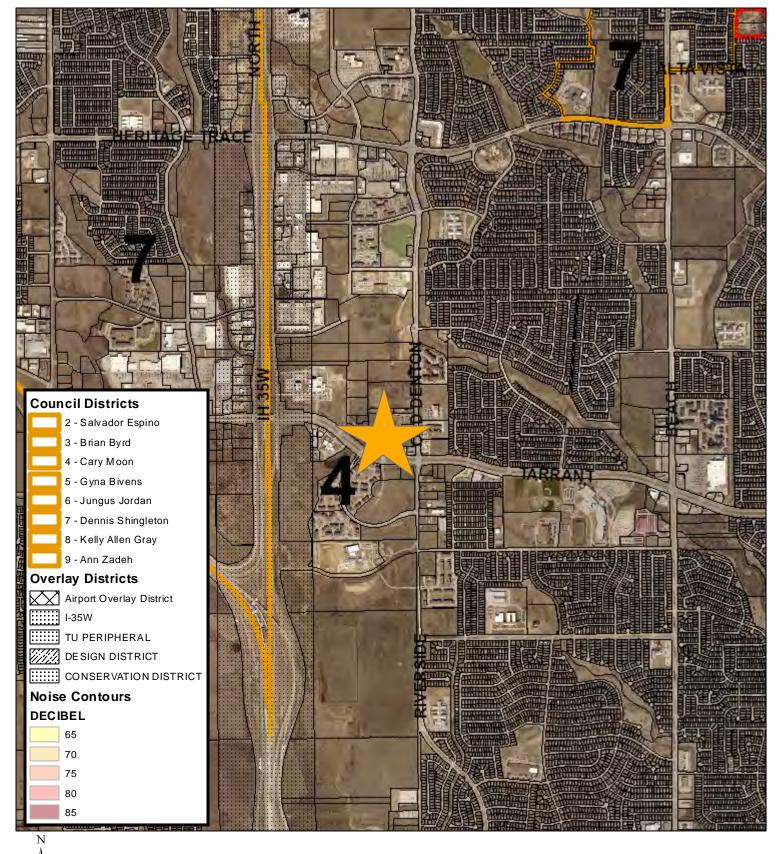


185

370

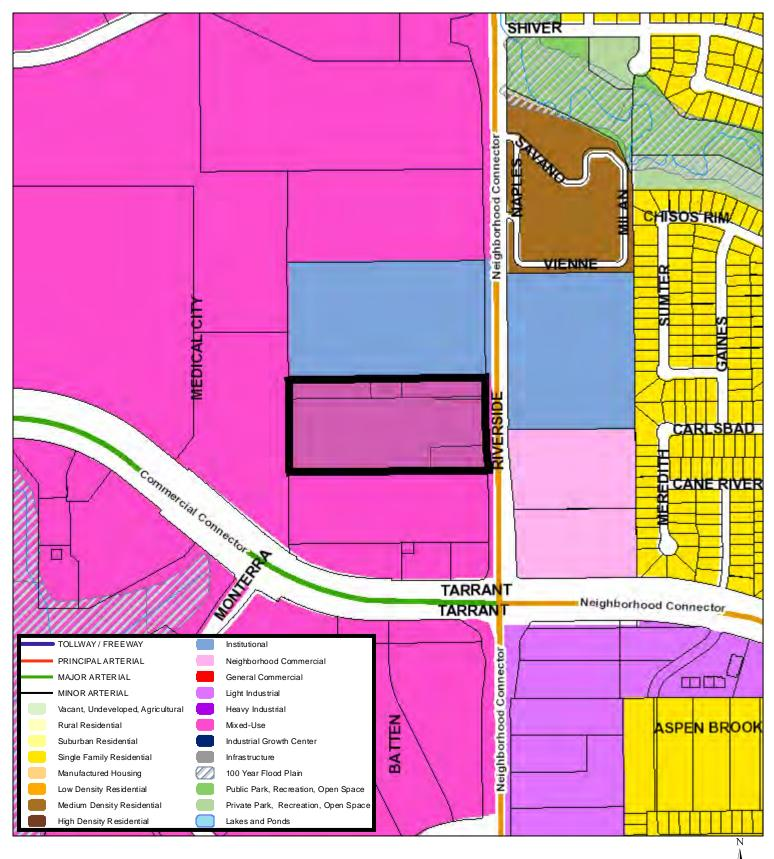
740 Feet







Future Land Use





Aerial Photo Map



