Yes X

Yes

Yes

Laura Evans

No

No X

 $No_X$ 



# ZONING MAP CHANGE STAFF REPORT

## **City Council Meeting Date:**

Council District 2

Continued

Surplus

Case Manager

Council Initiated

December 15, 2020

**Zoning Commission Recommendation:** 

Approval by a vote of 8-0

**Opposition:** 1 letter

Support: 1 letter; Northwest FW Alliance

Owner / Applicant: NTP35 LP

Site Location: 8100 - 8500 blocks Horseman Road Acreage: 63.17

Proposed Use: Required Plan for PD 1275

Staff Recommendation: Approval

#### Background:

The property is located south of the intersection of Harmon Road and Highway 287. The applicant is proposing a site plan for an industrial development. PD 1275 was approved in 2019 for all uses in "I" Light Industrial with revised development regulations for a 60 foot building setback adjacent to residential, 40 foot landscape buffer, and a masonry screening wall; site plan required

The site plan meets all applicable zoning ordinance regulations.

This case was continued at the October Zoning Commission meeting in order for staff to renotice the site with additional property.

#### Site Information:

#### Surrounding Zoning and Land Uses:

North PD 1275 / undeveloped East PD 1270 / undeveloped

South "A-5" One Family / single family West PD 1270; PD 1274 / undeveloped

Zoning History: ZC-19-172 from AG to PD/I and PD/G; subject site and surrounding

### Site Plan Comments:

The site plan as submitted is in general compliance with the Zoning Ordinance regulations.

(Comments made by Platting (Subdivision Ordinance), Transportation/Public Works, Fire, Park & Recreation, and Water Department staff <u>cannot be waived</u> through the Zoning Commission and City Council. Approval of the zoning site plan does not constitute the acceptance of conditions.)

#### **Public Notification:**

300 foot Legal Notifications were mailed on November 20, 2020. The following organizations were notified: (emailed November 16, 2020)

Organizations Notified	
North Fort Worth Alliance	West Fork Ranch HOA
Ridgeview OA	Chisholm Ridge HOA
Basswood Village HOA	Streams And Valleys Inc
Trinity Habitat for Humanity	Keller ISD
Northwest ISD	Eagle Mountain-Saginaw ISD

<sup>\*</sup>Not located within a registered Neighborhood Association

# Attachments:

- Area Zoning Map with 300 ft. Notification Area
- Site Plan
- Area Map
- Future Land Use Map Aerial Photograph



Applicant: NTP35 LP

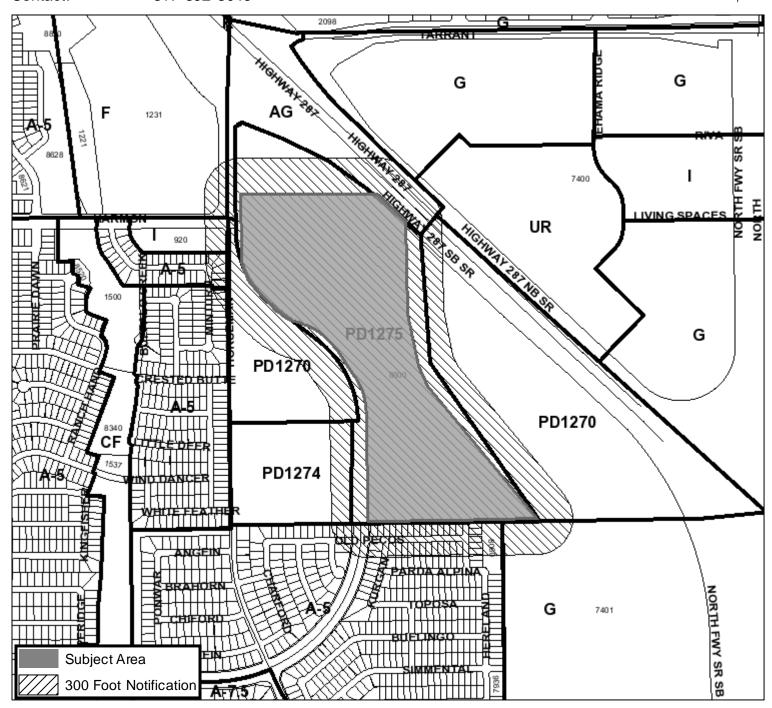
Address: 8100 - 8500 blocks Horseman Road

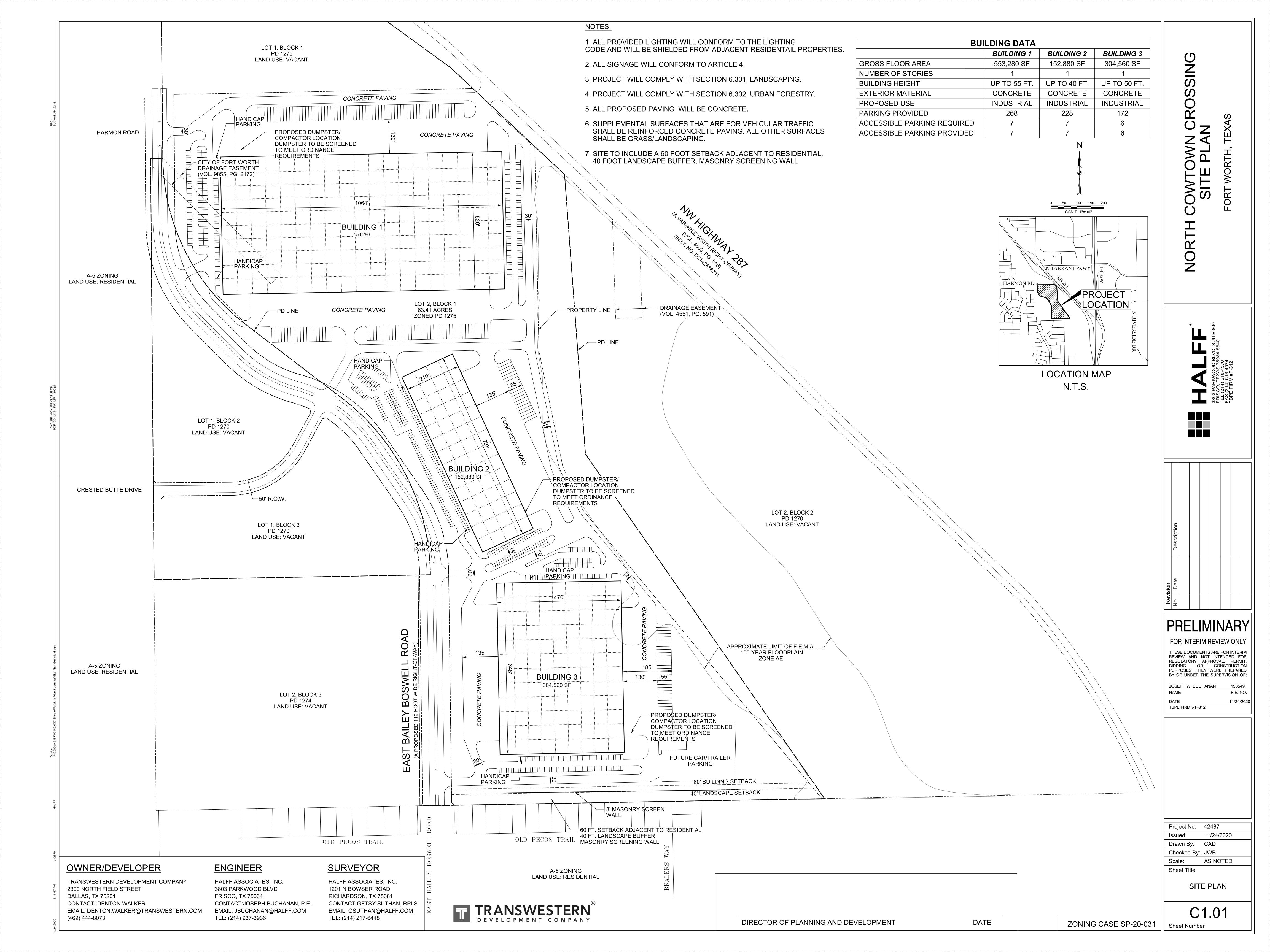
Zoning From: PD 1275

Zoning To: Required Site Plan for industrial uses

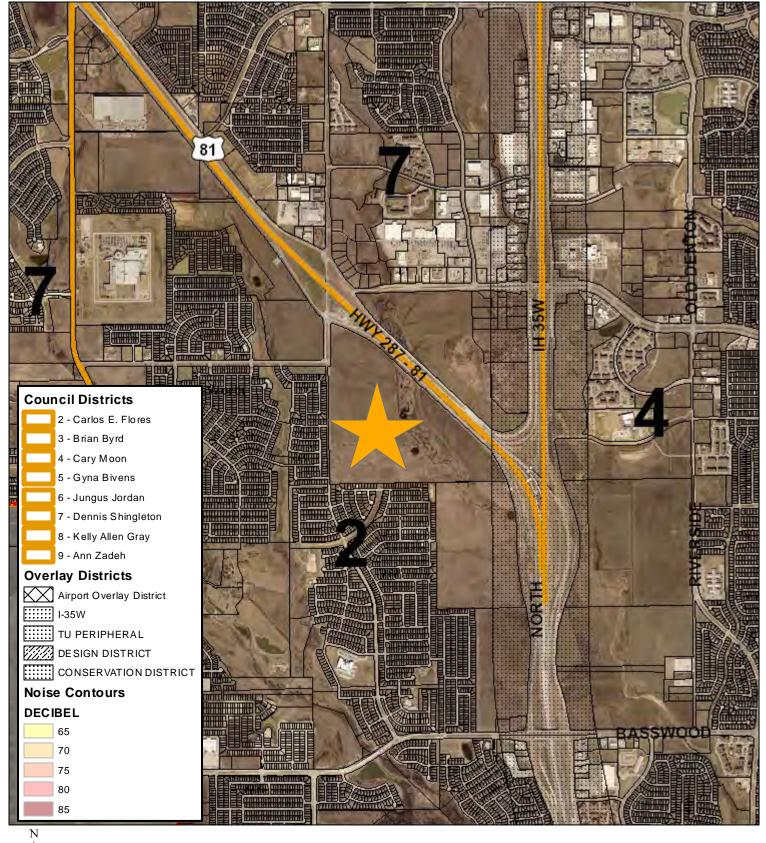
Acres: 63.17162502

Mapsco: 35EJ
Sector/District: Far North
Commission Date: 12/9/2020
Contact: 817-392-8043



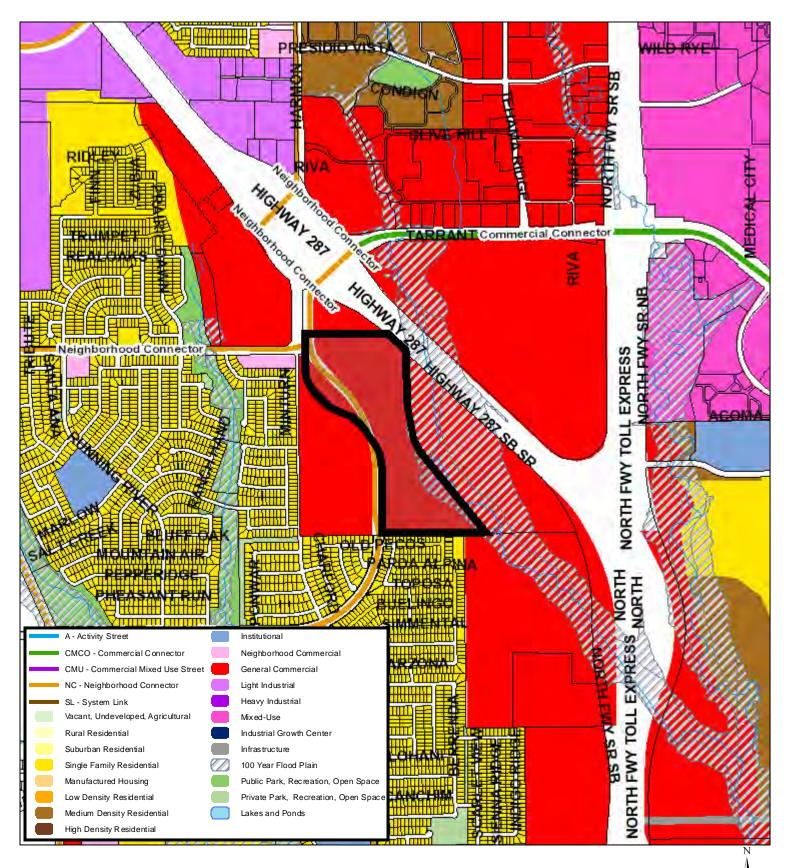








# **Future Land Use**





# **Aerial Photo Map**

