

ZONING MAP CHANGE STAFF REPORT

City Council Meeting Date:

Council District 6

November 10, 2020

Zoning Commission Recommendation:

Approval by a vote of 7-0

Opposition: none submitted **Support:** none submitted

Continued Yes No X
Case Manager Monica Lafitte
Surplus Yes No X
Council Initiated Yes No X

Owner / Applicant: FW2020 Land LLC

Site Location: 10200 Summer Creek Dr. Acreage: 8.16

Proposed Use: Increase the height & square footage of climate control

building, relocate covered RV storage area

Companion Cases: ZC-19-154

Staff Recommendation: Approval

Background:

The site is located off of Summer Creek Drive south of McPherson Boulevard; the western lot line is adjacent to Chisholm Trail Parkway. In 2019, the zoning was changed from "G" Intensive Commercial to "PD/G" Planned Development for all uses in "G" Intensive Commercial plus mini-warehouse facility; site plan included. The applicant is proposing to amend the following items of the existing PD (Planned Development) self-storage site plan:

- Reconfigure the placement and sizes of structures and drive aisles on site.
- Change from two separate climate controlled buildings to one climate controlled building.
- Increase the height of the large climate controlled storage building from 1 story to 3 stories.
- Increase the climate controlled storage building footprints from 66,714 square feet combined (52,314 and 14,400 for each building individually) to 90,000 square feet footprint in one building with a total square footage of 270,000.
- Remove the three detached self storage buildings along the north property line. The three along the south property line remain with slight changes to square footage.
- Change the shape and location of the RV/boat covered storage.
- Decrease the size of the office.
- Increase the number of parking spaces.
- Show the wrought iron fence around the site.
- Change location of the dumpster enclosure.

The RV/Boat Storage areas are covered, carport-type structures that are open on all sides.

The area on the west side of Building A, facing Chisholm Trail Parkway is a covered exterior loading and unloading area with automatic doors to the interior corridors. Most of the loading and unloading should be done in the secured interior area of Building A where the drive-though is depicted by dash marks.

Site Information:

Surrounding Zoning and Land Uses:

North "G" Intensive Commercial / retail

East "A-5" One-Family / vacant under construction and residential

South "G" Intensive Commercial / school

West "G" Intensive Commercial / Chisholm Trail Parkway

Zoning History: ZC-19-154 "G" Intensive Commercial to "PD/G" Planned Development for all

uses in "G" Intensive Commercial plus mini-warehouse facility; site plan included;

effective 12/29/19; (subject site)

Site Plan Comments:

The site plan as submitted is in general compliance with the Zoning Ordinance regulations.

(Comments made by Platting (Subdivision Ordinance), Transportation/Public Works, Fire, Park & Recreation, and Water Department staff <u>cannot be waived</u> through the Zoning Commission and City Council. Approval of the zoning site plan does not constitute the acceptance of conditions.)

Public Notification:

300 foot Legal Notifications were mailed on September 25, 2020.

The following organizations were notified: (emailed September 22, 2020)

Organizations Notified	
Panther Heights NA	Summer Creek Ranch HOA
District 6 Alliance	Streams And Valleys Inc
Trinity Habitat for Humanity	Crowley ISD

Not within a registered neighborhood association.

Attachments:

- Area Zoning Map with 300 ft. Notification Area
- Site Plan
- Area Map
- Future Land Use Map
- Aerial Photograph
- "Chisholm Trail Ranch Self-Storage PD-1265" Area Zoning Map



Applicant: FW2020 LLC

Address: 10200 Summer Creek Drive

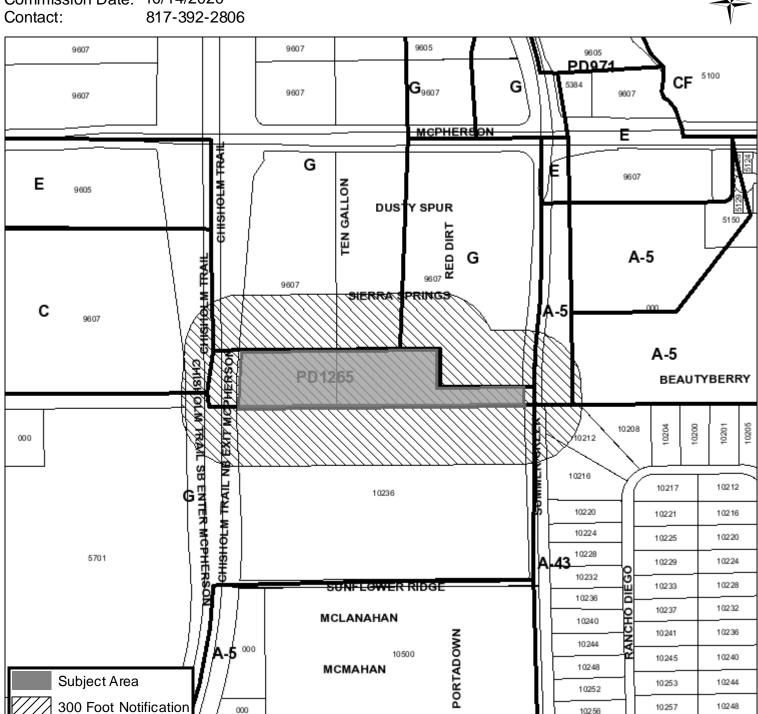
Zoning From: PD 1265

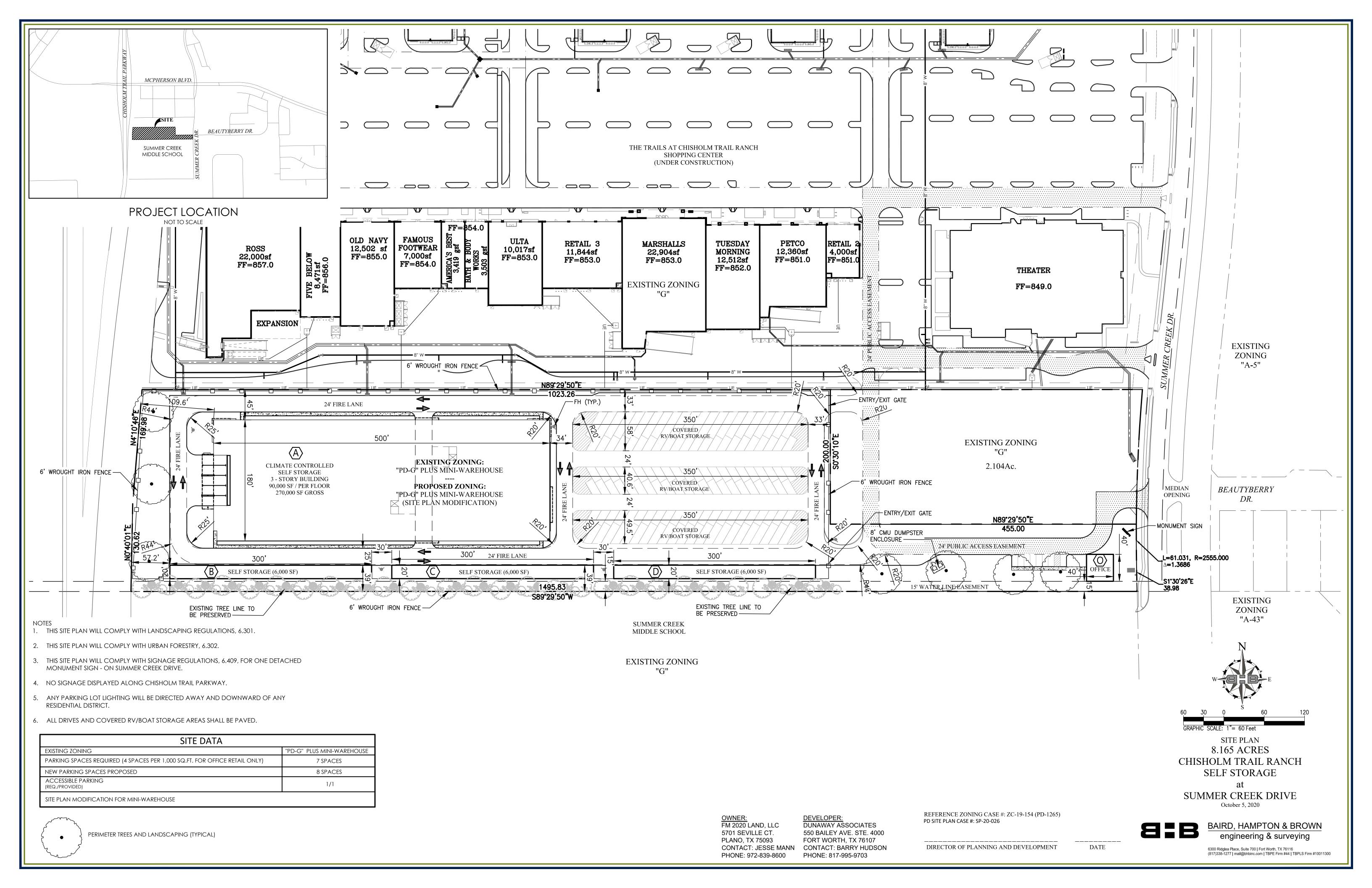
Zoning To: Amend site plan for PD 1265

Acres: 8.16545637

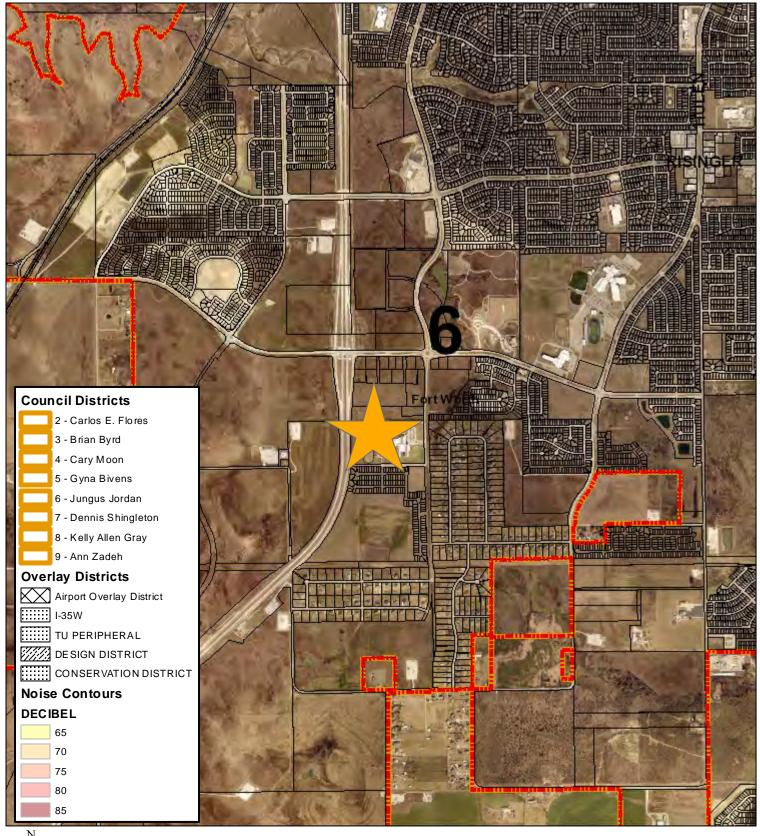
Mapsco: 102Z

Sector/District: Far Southwest
Commission Date: 10/14/2020
Contact: 817-392-2806



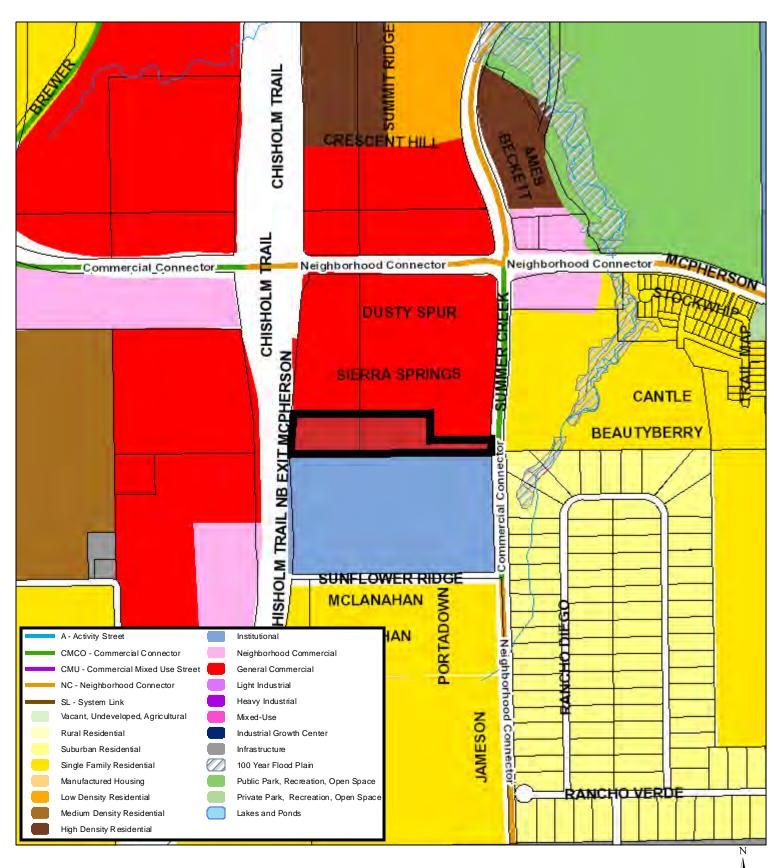








Future Land Use





Aerial Photo Map



