Case Number

<u>ZC-20-113</u>



ZONING MAP CHANGE STAFF REPORT

City Council Meeting Date: September 15, 2020

Council District 7

•	Commis I by a vote	sion Recomr e of 7-0	mendation:	Continued Case Manager Surplus Council Initiated	Yes No <u>_X</u> _ <u>Laura Evans</u> Yes No <u>_X</u> _ Yes No _X_
		ter; 1 notice Heights NA; 1 I	etter		
Owner / Applicant:		Gail Lan	dreth		
Site Location:		4730 Pers	hing Avenue	Acreage: 0.16	
Proposed Use:		Historic Designation			
Request:	From:	"A-5" One Family			
	<u>To:</u>	Add HSE High	ly Significant Endangere	ed Historic Overlay	
Land Use Compatibility:			No effect.		
Comprehensive Plan Consistency:			Requested change	e is consistent.	
Staff Recommendation:			Approval		

Background:

The applicant is requesting to designate 4730 Pershing Avenue as a Highly Significant Endangered Landmark (HSE). The structure/site at 4730 Pershing Avenue meets 3 of the 10 designation criteria, which is consistent with the requirements of the ordinance for Highly Significant Endangered Landmark (HSE) properties.

- Criterion 1: Is distinctive in character, interest or value, and exemplifies the cultural, economic, social, ethnic or historical heritage of the City of Fort Worth, State of Texas or the United States.
- Criterion 2: Is an important example of a particular architectural type or specimen or embodies elements of architectural design, detail, material, or craftsmanship that represent a significant architectural innovation in Fort Worth.
- Criterion 5: Bears a significant relationship to other distinctive buildings, structures, sites, objects or areas, either as an important collection of properties of architectural style, or craftsmanship with few intrusions, or by contributing to the overall character of the area according to a plan based on architectural, historic or cultural motif.

Site Information:

Surrounding Zoning and Land Uses:

North	"A-5" One Family / single family
East	"A-5" One Family / single family
South	"A-5" One Family / single family
West	"A-5" One Family / single family
Zoning Hist	<u>ory</u> : None

Public Notification:

300 foot Legal Notifications were mailed on August 21, 2020.

The following organizations were notified: (emailed August 19, 2020)

Organizations Notified				
Westside Alliance	Como NAC			
Arlington Heights NA	Alamo Heights NA			
West Byers NA	Sunset Heights NA			
Crestline Area NA	Streams And Valleys Inc			
Trinity Habitat for Humanity	Camp Bowie District, Inc			
Fort Worth ISD				

*Located within this Neighborhood Association

Development Impact Analysis:

1. Land Use Compatibility

The requested "HSE" zoning overlay will not change the base zoning; as a result, there will be no effect on compatibility.

2. Comprehensive Plan Consistency – Arlington Heights

The proposed historic designation **is consistent** with the below policies and strategies of Chapter 13, the Historic Preservation Section of the 2016 Comprehensive Plan:

- Protect, enhance and perpetuate landmarks and districts of historical, cultural, architectural, or archaeological importance to Fort Worth.
- Foster civic pride by recognizing accomplishments of the past.
- Facilitate the designation of significant districts, sites, and structures with an overlay for Demolition Delay, Historic and Cultural Landmark, or Highly Significant Endangered.

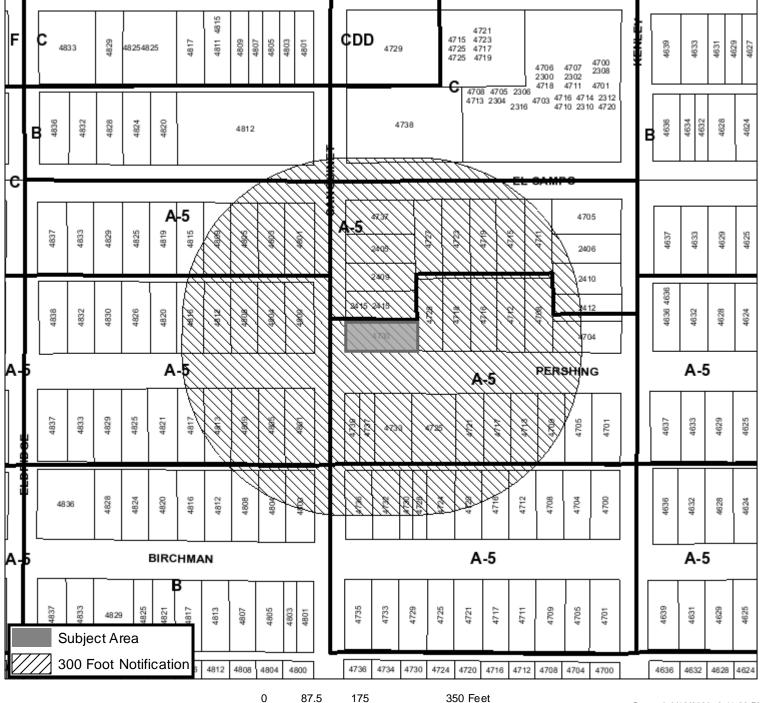
Attachments:

- Area Zoning Map with 300 ft. Notification Area
- Area Map
- Future Land Use Map
- Aerial Photograph
- HCLC Report

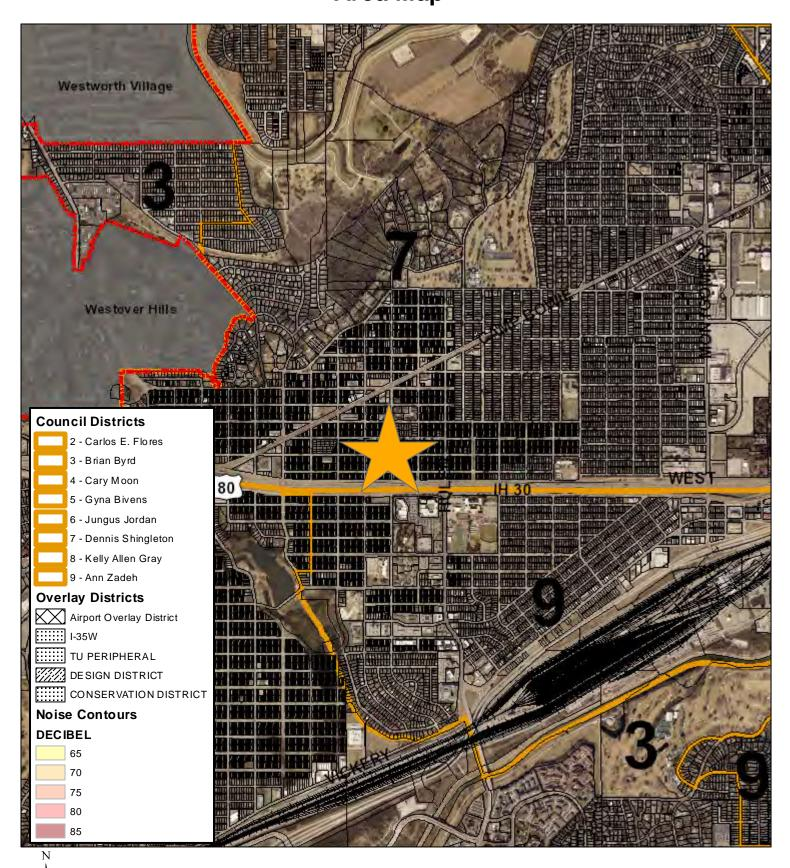


Area Zoning Map

Applicant:	Gail Landreth by the City of Fort Worth
Address:	4730 Pershing Avenue
Zoning From:	A-5
Zoning To:	Add Historic Significantly Endangered Overlay
Acres:	0.16149817
Mapsco:	75K
Sector/District:	Arlington Heights
Commission Date:	9/9/2020
Contact:	817-392-8043



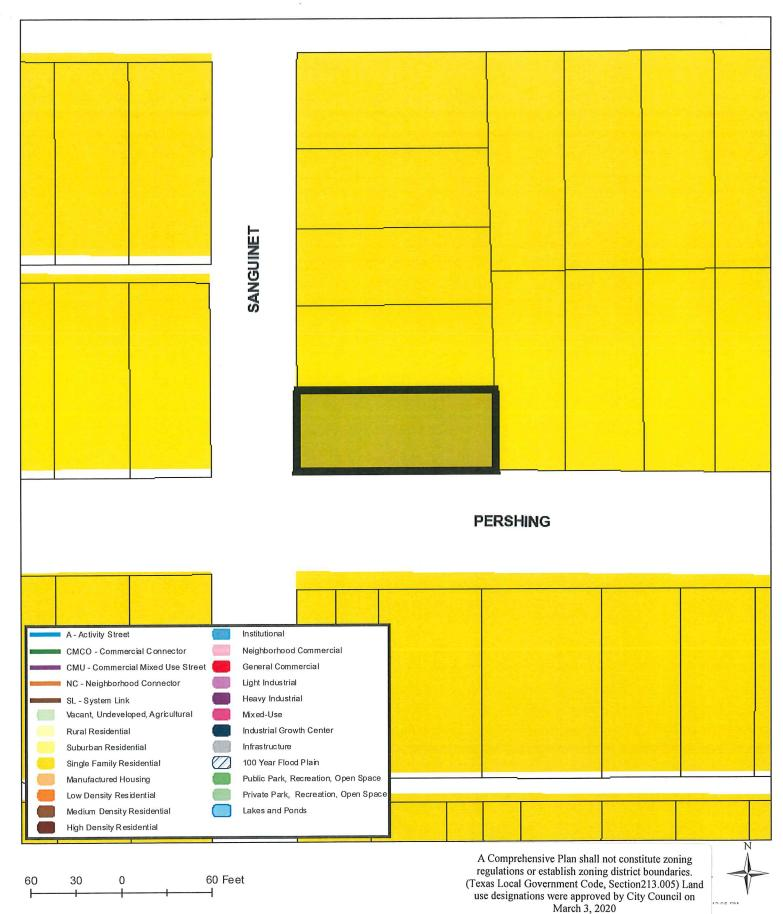




0



Future Land Use





Aerial Photo Map

