Yes

Yes ____

Yes

Lynn Jordan

No _X_

No



ZONING MAP CHANGE STAFF REPORT

City Council Meeting Date: Council District

August 18, 2020

Zoning Commission Recommendation:

Approval by a vote of 9-0

Opposition: none submitted **Support:** none submitted

Owner / Applicant: Fort Worth Everman/Risinger Development, LLC

Site Location: 300 block Successful Drive Acreage: 5.30

Proposed Use: Truck and trailer parking

Request: From: "I" Light Industrial

To: Add Conditional Use Permit (CUP) for truck and trailer parking; site plan included

Continued

Surplus

Case Manager

Council Initiated

Land Use Compatibility: Requested change is compatible.

Comprehensive Plan Consistency: Requested change is consistent.

Staff Recommendation: Approval

Background:

The subject property is located south of Everman Parkway and west of Successful Drive. The applicant is requesting a Conditional Use Permit (CUP) to allow for truck and trailer parking without a primary use. The applicant has indicated this site will be a location for a secure truck/trailer parking and staging area for the various warehouse uses in this business park. The property is not located within an Industrial Growth Center and is currently developing to industrial uses.

Conditional uses are those uses which are generally compatible with the permitted land uses in a given zoning district, require individual review of their proposed location, design and configuration, and the imposition of conditions in order to ensure the appropriateness of the use at a particular location.

While an accessory use without a primary use is not permitted in the "I" zoning district by right, allowing it by CUP with a site plan and a time limit may help mitigate any concerns, as well as give options for the CUP to be revoked in the event of code violation convictions.

This case is expected to be heard by the City Council August 18, 2020.

Through Ordinance 23609 effective March 29, 2019, the Conditional Use Permit allows for an unlimited time period for the operation of a use unless otherwise approved by the City Council. If a time limit is established for a Conditional Use Permit, the renewal of the CUP shall be considered through the public hearing process and approved by the City Council. A CUP shall expire if no permitting action is taken

within six months of approval or cease of the use for six months. A CUP may be revoked through the public hearing process if necessary after convictions of one or more code violations.

Per Section 4.407 (a), the following general rules apply to all conditional uses:

- a) Conditional use permits in residential districts shall be limited to those uses designated "CUP" in the Residential District Use Table in Chapter 4, Article 6, Section 4.603.
- b) Approval of a conditional use permit shall authorize only the particular use or category of related uses for which the conditional use permit is issued.
- c) A conditional use shall not be enlarged, extended or otherwise modified unless approved by the City Council or approved administratively as applicable.
- d) The use of property for the purposes described in a conditional use permit shall not commence until a certificate of occupancy has been issued. A certificate of occupancy shall not be issued until all or approvals which may be required by the Codes and Ordinances of the City, including, but not limited to, a Building Permit, a Certificate Of Occupancy and subdivision approval have been satisfied.

Section (d) provides the following Conditional Use Permit factors in consideration of appropriateness of a request:

- a) The proposed use is consistent with the Comprehensive Plan;
- b) The proposed use is compatible with the existing and adjacent uses.
- c) The proposed use meets all supplemental use standards specifically applicable to the use as set forth in Chapter 5;
- d) The proposed use is compatible with and preserves the character and integrity of adjacent development and neighborhoods;
- e) The proposed use is not materially detrimental to the public health, safety, and welfare, or results in material damage or prejudice to other property in the vicinity.

Site Information:

Surrounding Zoning and Land Uses:

North "I" Light Industrial / vacant East "I" Light Industrial / vacant

South "K" Heavy Industrial / gas compressor pad site West "K" Heavy Industrial / gas compressor pad site

Zoning History: None

Site Plan Comments:

The site plan as submitted is in general compliance with the Zoning Ordinance regulations.

(Comments made by Platting (Subdivision Ordinance), Transportation/Public Works, Fire, Park & Recreation, and Water Department staff <u>cannot be waived</u> through the Zoning Commission and City Council. Approval of the zoning site plan does not constitute the acceptance of conditions.)

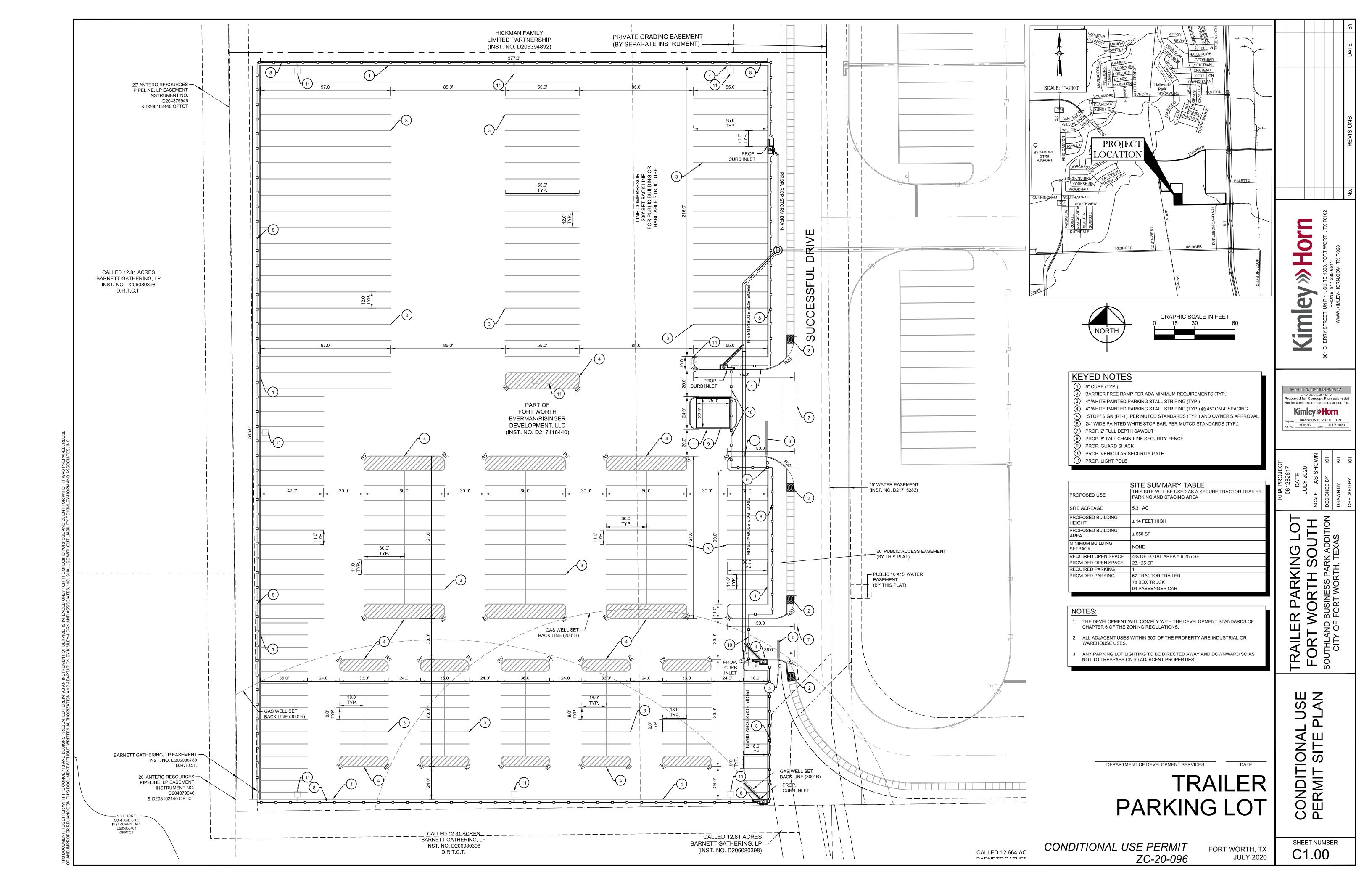
Public Notification:

300 foot Legal Notifications were mailed on July 22, 2020.

The following organizations were notified: (emailed July 21, 2020)

Organizations Notified	
Lincolnshire NA	Southbrooke Park NA*
Streams And Valleys Inc	Trinity Habitat for Humanity
District 6 Alliance	
Crowley ISD	Everman ISD

^{*}Closest registered Neighborhood Association



Development Impact Analysis:

1. Land Use Compatibility

The applicant is proposing to change the zoning to add a CUP for truck and trailer parking. Surrounding uses are primarily vacant with a gas compressor site to the south and west. One industrial warehouse building has been built along Everman Parkway with more planned for this area.

The proposed parking is compatible with surrounding uses.

2. Comprehensive Plan Consistency – Sycamore

The 2020 Comprehensive Plan designates the subject property as Light Industrial. The proposed parking meets the below policies within the following Comprehensive Plan:

• Locate large industrial uses along freight rail lines, highways, or airports within industrial growth centers and other appropriate locations

Based on conformance with the policy stated above, the proposed zoning **is consistent** with the Comprehensive Plan.

Attachments:

- Area Zoning Map with 300 ft. Notification Area
- Site Plan
- Area Map
- Future Land Use Map
- Aerial Photograph



Area Zoning Map
FW Everman/Risinger Development LLC

Applicant:

Address: 300 block Successful Drive

Zoning From:

Add Conditional Use Permit for truck and trailer parking Zoning To:

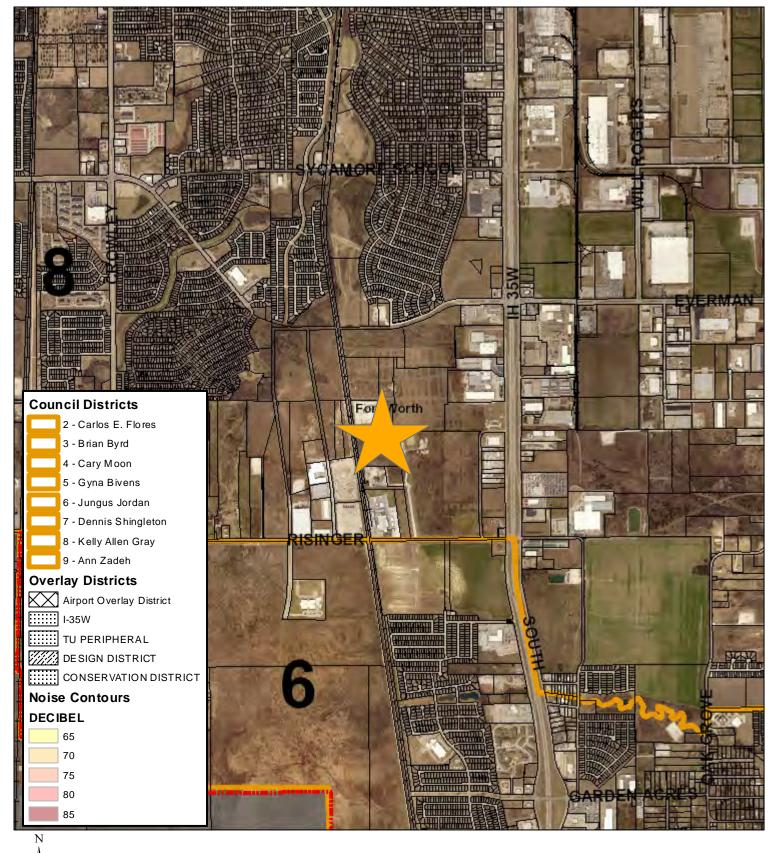
5.31051506 Acres:

105N Mapsco: Sycamore Sector/District: Commission Date: 8/12/2020 817-392-2495 Contact:





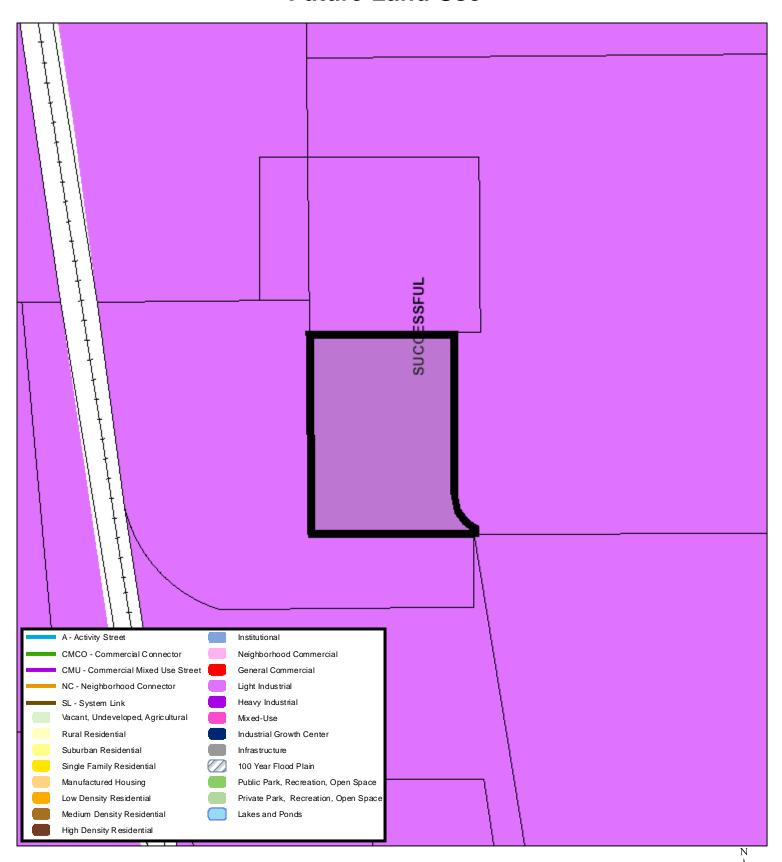




4,000 Feet



Future Land Use





Aerial Photo Map



