Case Number

SP-20-007



ZONING MAP CHANGE STAFF REPORT

City Council Meeting Date:

June 2, 2020

Council District 5

Zoning Commission Recommendation: Approval by a vote of 7-0			Continued Case Manager Surplus Council Initiated			Yes	nn Jordan
Opposition: none submitted Support: none submitted							
Owner / Applicant:	CSY Trinity, LLC						
Site Location:	10900 – 11000 blocks T	rinity Bo	ouleva	rd		Acreage:	12.72
Proposed Use:	Amend Site Plai requirement	for	PD	1234	to	reduce	landscape

Staff Recommendation: Approval

Background:

The applicant is requesting a zoning change to amend the site plan for PD 1234 to reduce the overall landscaping requirement previously approved. The property is located on the north side of Trinity just west of Mosier Valley.

The zoning case from 2019 (ZC-19-033) was approved for "I" Light Industrial plus outdoor storage and truck parking with no primary use; site plan approved. The site plan showed a 30 foot landscape buffer within the 40 foot TRA (Trinity River Authority) easement to consist of small to medium caliper trees with appropriate spacing of 25' for the small or medium trees. The applicant is asking to reduce the tree canopy requirement since TRA won't allow for plantings in their easement. The overall configuration of the contractor storage yard has changed.

Site Information:

Surrounding Zoning and Land Uses:

North "J" Medium Industrial / vacant

East "J" Medium Industrial / Water Treatment Facility

South "MH" manufactured Housing / mobile home subdivision and communication tower West "AG" Agricultural / vacant

Zoning History: ZC-19-033 from "AG" to PD/I plus outdoor storage and truck parking with no primary use; site plan approved; effective 06/20/19; subject area

Site Plan Comments:

The site plan as submitted is not in general compliance with the Zoning Ordinance regulations.

1. Site plan indicates a 30 ft. landscape buffer within the TRA easement small and medium caliber trees with appropriate spacing. *(development regulation, recommended approval)*

(Comments made by Platting (Subdivision Ordinance), Transportation/Public Works, Fire, Park & Recreation, and Water Department staff <u>cannot be waived</u> through the Zoning Commission and City Council. Approval of the zoning site plan does not constitute the acceptance of conditions.)

Public Notification:

300 foot Legal Notifications were mailed on April 22, 2020.

The following organizations were notified: (emailed April 21, 2020)

Organizations Notified					
East Fort Worth, Inc.	Streams and Valleys, Inc.				
Trinity Habitat for Humanity	Hurst Euless Bedford ISD				

*Located within this registered Neighborhood Association

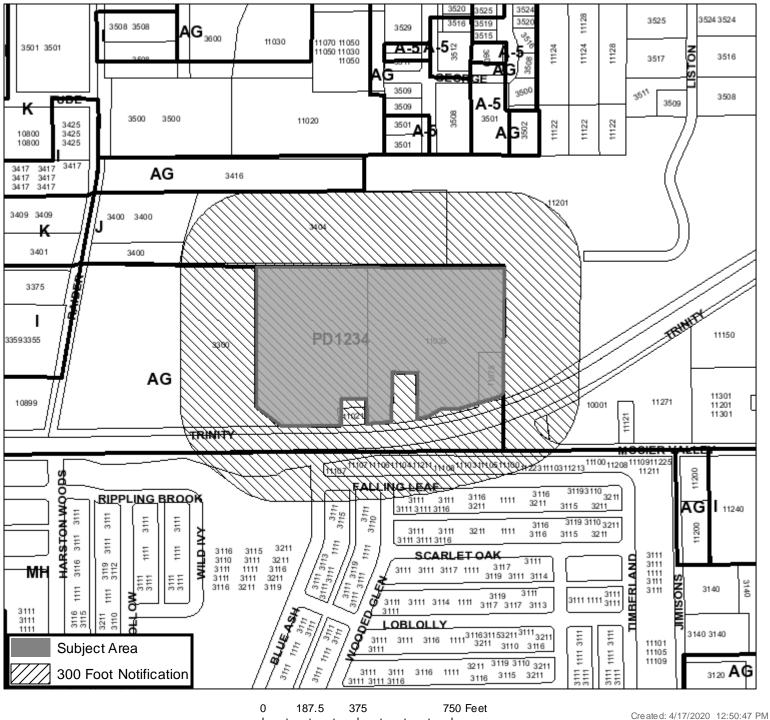
Attachments:

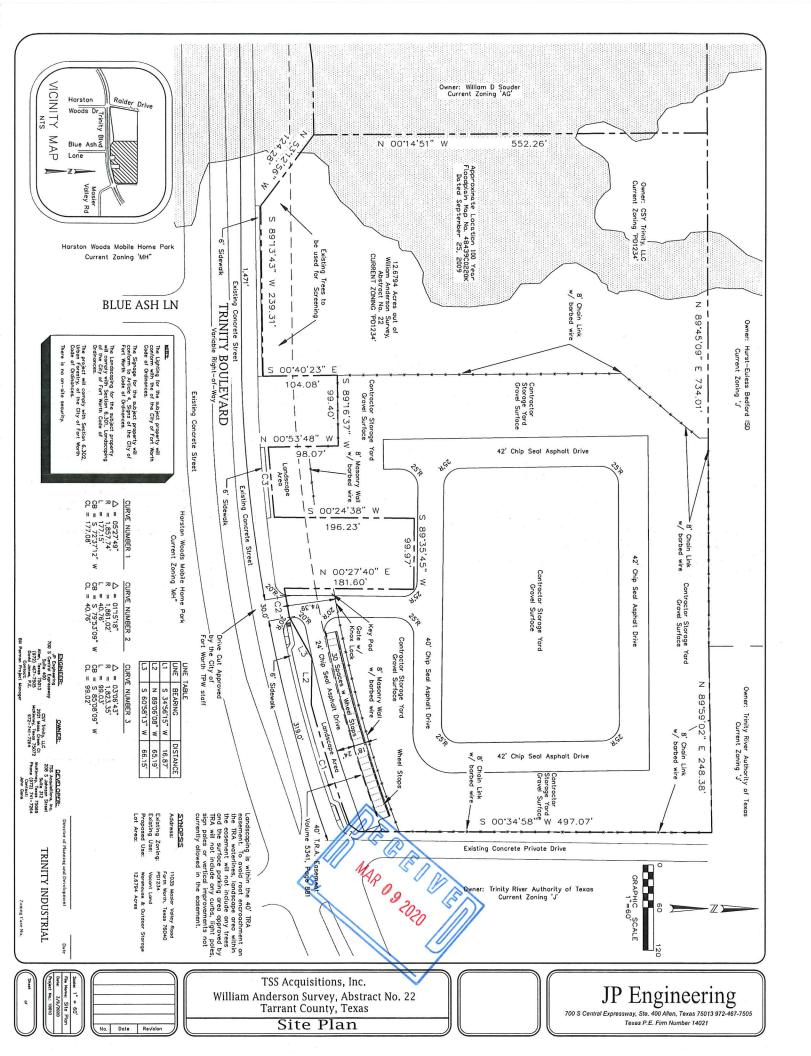
- Area Zoning Map with 300 ft. Notification Area
- Site Plan
- Area Map
- Future Land Use Map
- Aerial Photograph



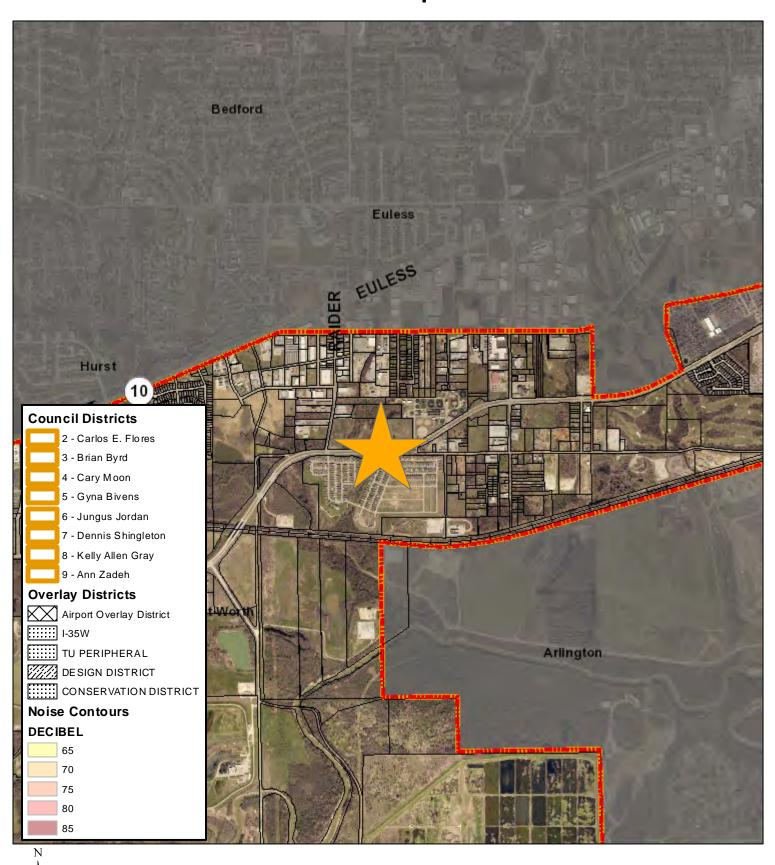
Area Zoning Map

Applicant:	CSY Trinity, LLC
Address:	10900 - 11000 blocks Trinity Boulevard
Zoning From:	PD 1234
Zoning To:	Amend site plan to reduce landscape requirement
Acres:	12.72532956
Mapsco:	54XY
Sector/District:	Eastside
Commission Date:	5/13/2020
Contact:	817-392-2495
	/ 3520 3525





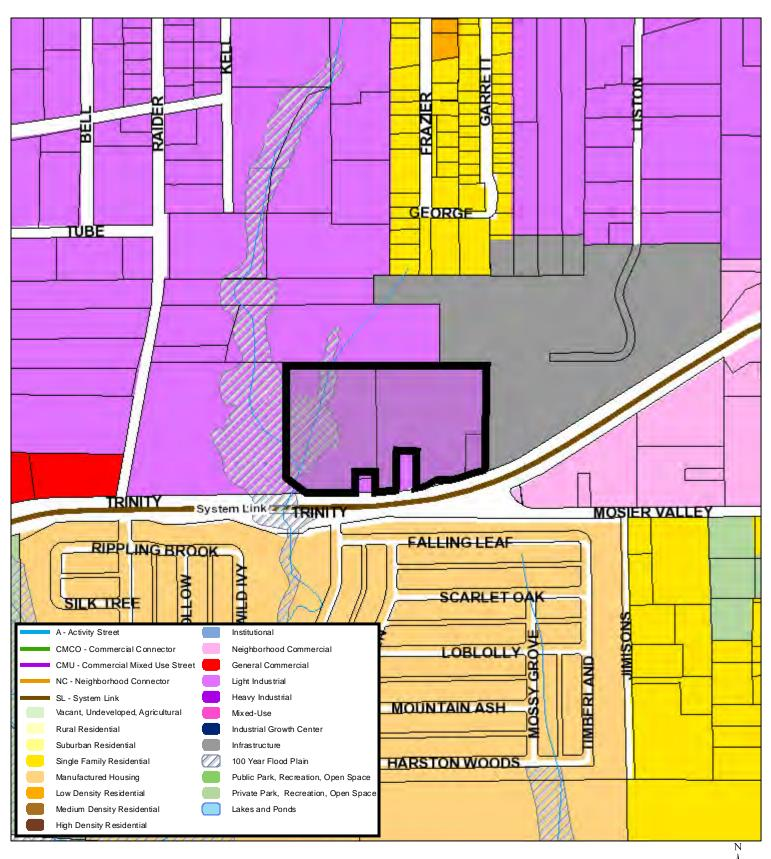




0



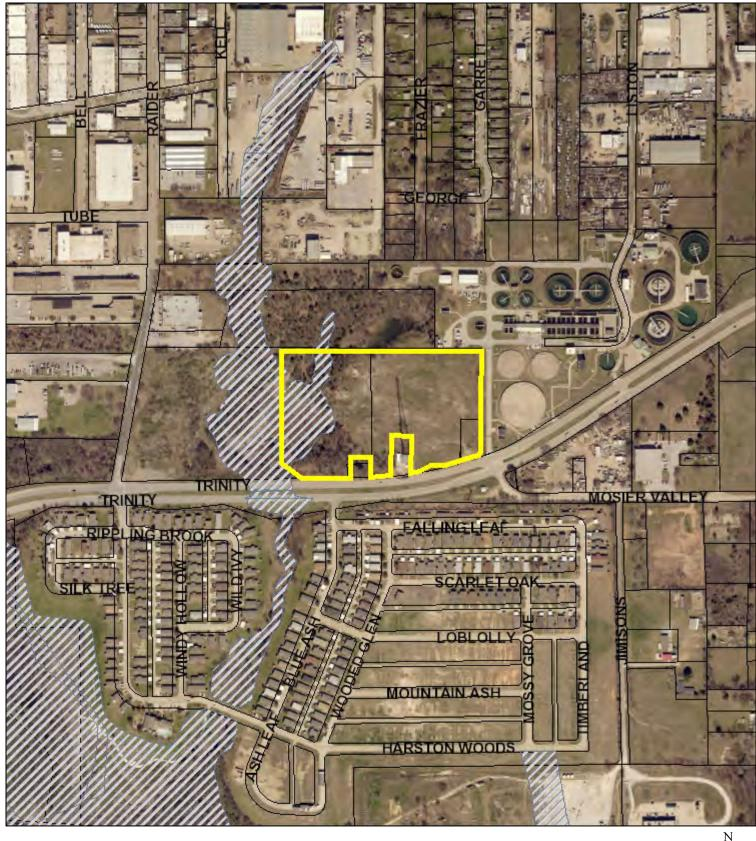
Future Land Use



A Comprehensive Plan shall not constitute zoning regulations or establish zoning district boundaries. (Texas Local Government Code, Section 213.005.) Land use designations were approved by City Council on March 5, 2019.



Aerial Photo Map



ſ