Yes

Yes ___

Yes

Laura Evans

No X_

No X



ZONING MAP CHANGE STAFF REPORT

City Council Meeting Date:

Council District 6

Continued

Surplus

Case Manager

Council Initiated

December 3, 2019

Zoning Commission Recommendation:

Approval by a vote of 9-0

Opposition: None Support: None

Owner / Applicant: Summer Creek Station LLC

Site Location: 5369 Sycamore School Road Acreage: 1.093

Proposed Use: Required site plan for PD 471

Staff Recommendation: Approval

Background:

The property is located on the south side of Sycamore School Road, between Chisholm Trail Parkway and Summer Creek Drive. The applicant is proposing a site plan for a drive-through restaurant. The PD 471 zoning was approved in 2002 for all uses in "F" General Commercial District, and excluding: Tattoo Parlor, Sexually Oriented Business, Shooting ranges (Indoor), Gambling Facilities, and Pawn Shops; site plan required.

The site plan meets all applicable zoning ordinance regulations.

Site Information:

Surrounding Zoning and Land Uses:

North "C" Medium Density Multifamily / multifamily

East PD 471 / undeveloped South PD 471 A / undeveloped West PD 471 / commercial

Zoning History: ZC-02-299 from C, F, and G to PD 471; effective 1/28/03; subject site and

surrounding

Site Plan Comments:

The site plan as submitted is in general compliance with the Zoning Ordinance regulations.

(Comments made by Platting (Subdivision Ordinance), Transportation/Public Works, Fire, Park & Recreation, and Water Department staff <u>cannot be waived</u> through the Zoning Commission and City Council. Approval of the zoning site plan does not constitute the acceptance of conditions.)

Public Notification:

300 foot Legal Notifications were mailed on October 25, 2019.

The following organizations were notified: (emailed October 22, 2019)

Organizations Notified	
Summer Creek South HOA	Villages of Sunset Pointe HA
Summer Creek Meadows HA*	Summer Creek HA
District 6 Alliance	Streams And Valleys Inc
Trinity Habitat for Humanity	Fort Worth ISD
Crowley ISD	

^{*}Closest registered Neighborhood Association

Attachments:

- Area Zoning Map with 300 ft. Notification Area
- Site Plan
- Area Map
- Future Land Use Map
- Aerial Photograph



Area Zoning Map

Applicant: Summer Creek Station LLC
Address: 5369 Sycamore School Road
Zoning From: PD 471 for certain F uses

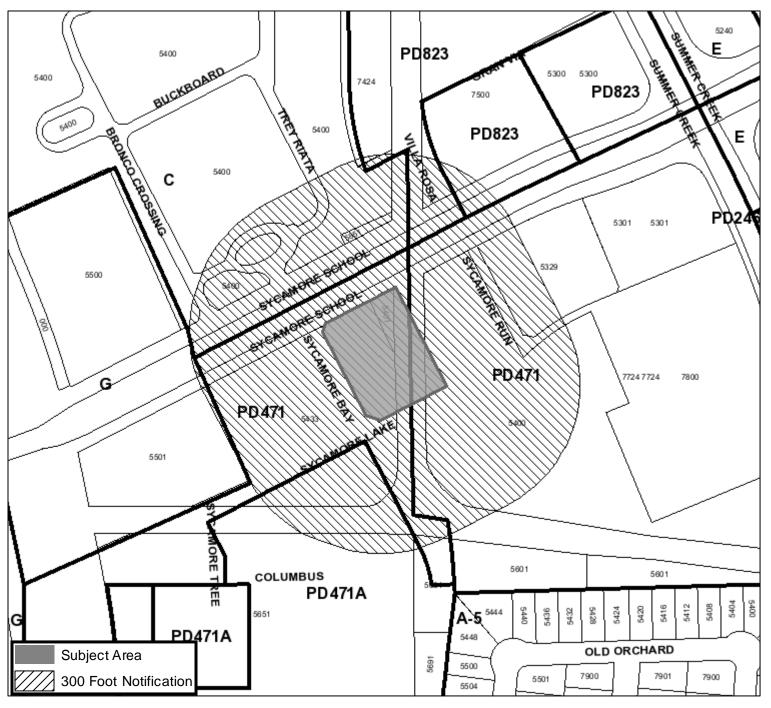
Zoning To: Site Plan for restaurant with drive-through

Acres: 1.09338311

Mapsco: 102M

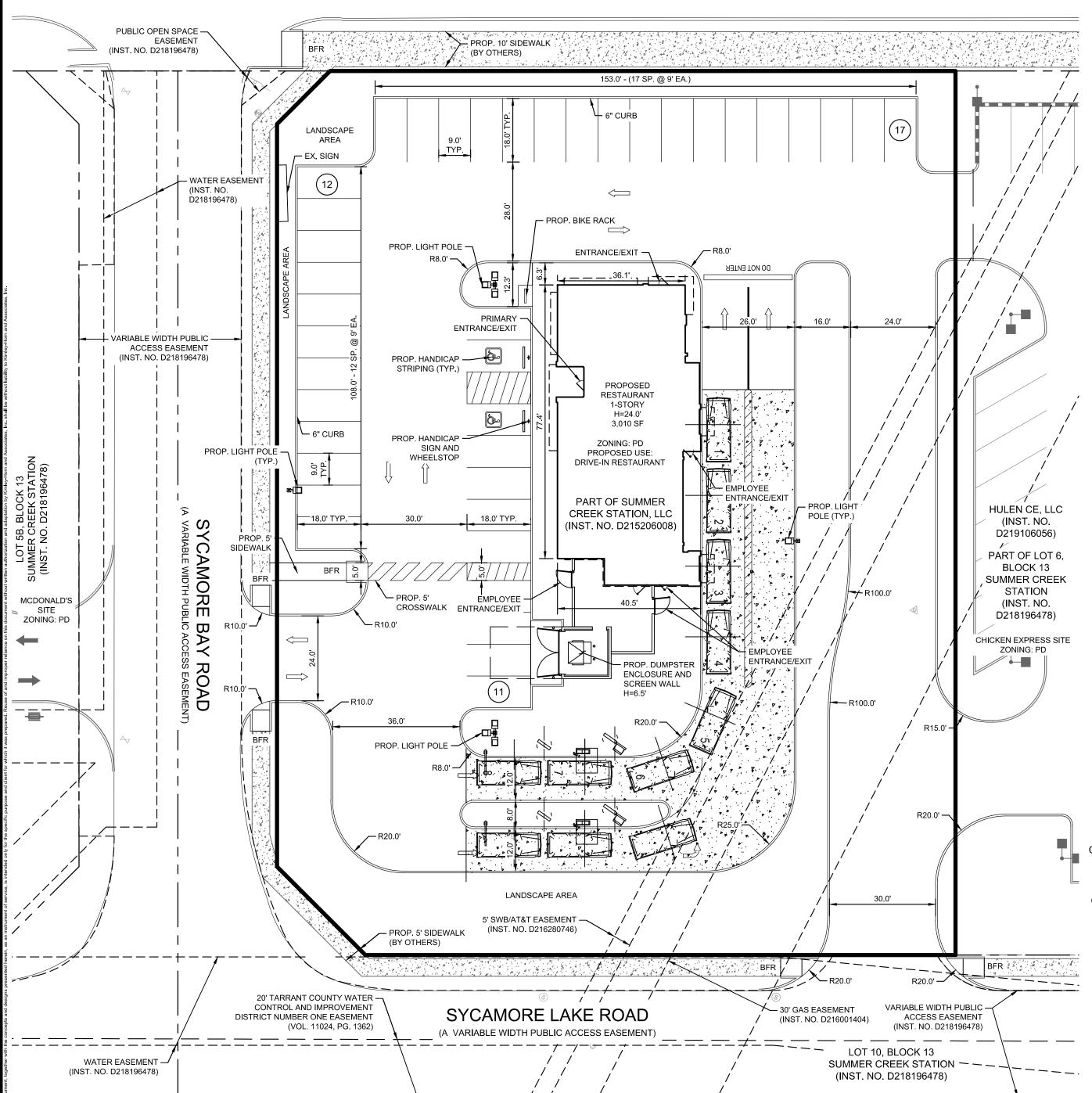
Sector/District: Wedgwood
Commission Date: 11/13/2019
Contact: 817-392-8043



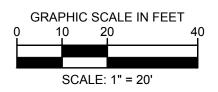


SYCAMORE SCHOOL ROAD

(A 130-FOOT WIDE RIGHT-OF-WAY)







LEGEND

SITE BOUNDARY TRAFFIC FLOW DIRECTION

 $\qquad \qquad \Longrightarrow$

PROP. LIGHT POLE (REF. LIGHTING PLANS)

SITE PLAN NOTES:

- ALL RADII ARE 5' UNLESS OTHERWISE NOTED. ALL PROVIDED SITE LIGHTING WITH CONFORM TO LIGHTING CODE.
- ALL SIGNAGE WILL CONFORM TO ARTICLE 4, SIGNS.
- PROJECT WILL COMPLY WITH SECTION 6.301 (LANDSCAPING). PROJECT WILL COMPLY WITH SECTION 6.302, URBAN FORESTRY.

SITE DATA	
ZONING	PD 471
PROPOSED USE	RESTAURANT W/ DRIVE THRU
DRIVE-THRU QUEUE REQUIRED	10 CARS
DRIVE-THRU QUEUE PROVIDED	11 CARS
LEGAL DESCRIPTION	LOT 6R1, BLOCK 13 SUMMER CREEK STATION
REQUIRED PARKING (ADA) (1 SPACE/ 100 SF)	31 (2)
PROVIDED PARKING (ADA)	40 (2)
BUILDING HEIGHT	24.0' - 1 STORY
LANDSCAPE AREA	26.2%

VICINITY MAP



ARCHITECT **CHARLES WILLIAM POPE &** ASSOCIATES 151 W RHAPSODY DRIVE SAN ANTONIO, TX 78216 CONTACT: JACOB GOMEZ PHONE: 210-349-6005

ENGINEER KIMLEY-HORN **801 CHERRY STREET** FORT WORTH, TX 76102 CONTACT: JOHN AINSWORTH PHONE: 817-339-2253

OWNER AMPLER DEVELOPMENT, LLC 2601 NORTHWEST **EXPRESSWAY** OKLAHOMA CITY, OK 73112 CONTACT: NICK BOYLE PHONE: 512-468-7088

DIRECTOR OF PLANNING AND DEVELOPMENT

DATE


BURGER KING SUMMER CREEK STATION SP-19-016

REVISIONS:



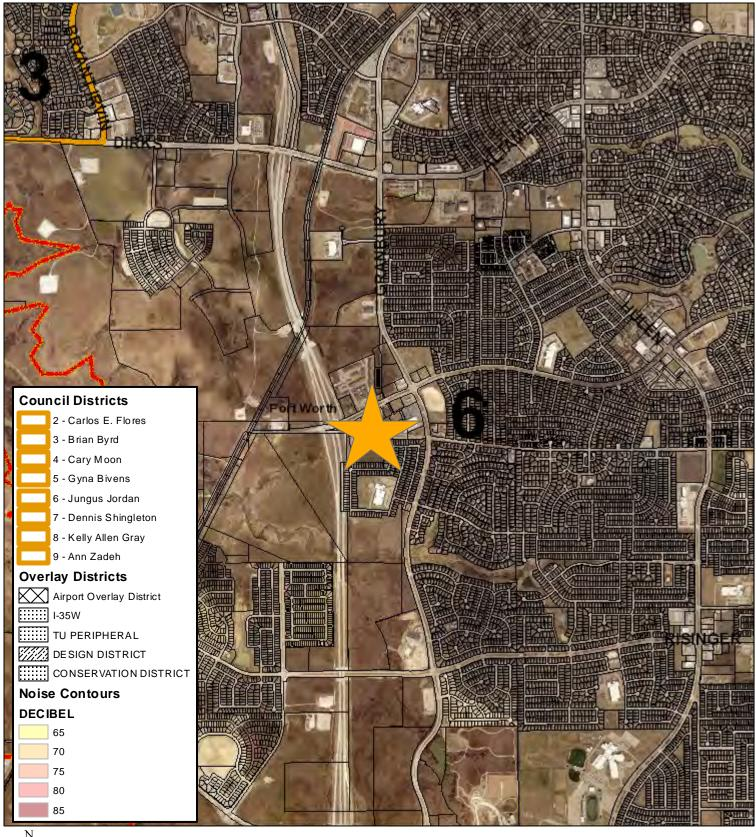
Kimley » Horn

Kimley**≫Horn** gineer JOHN D. AINSWORTH
E: No. 123258 Date OCT. 2019



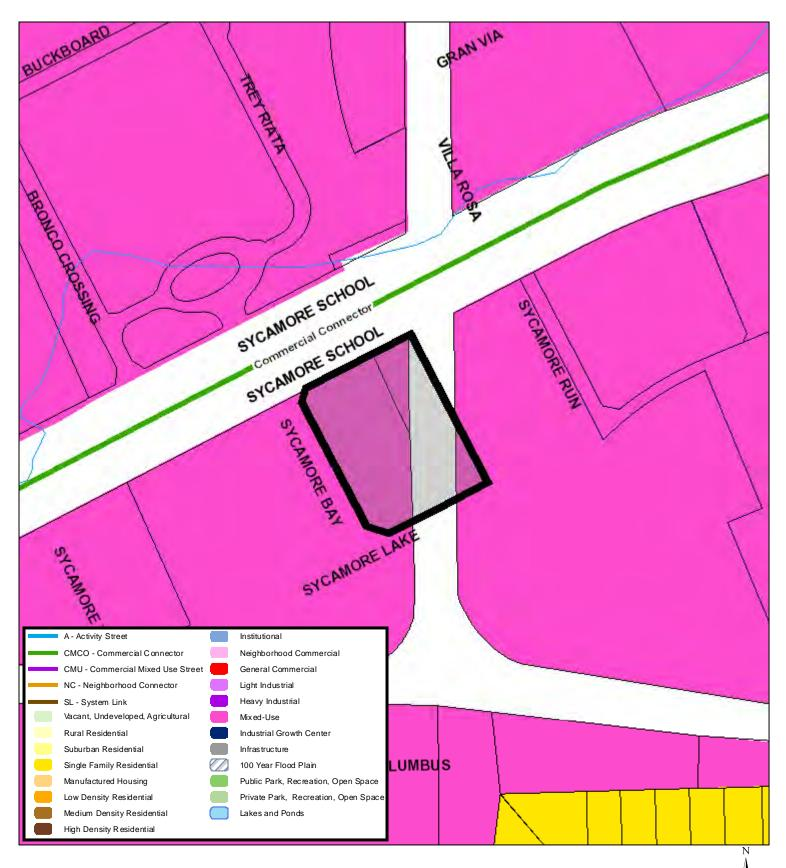
DATE: OCTOBER 30, 2019 JOB NO: 061304304 DRAWN BY: SHEET NUMBER:







Future Land Use





SYCAMORE SCHOOL SYCAMORE SCHOOL SYCAMORELAY COLUMBUS

