Yes

Yes

Lynn Jordan

Yes \_\_\_ No \_<u>X</u>

No X

 $No_X$ 



### ZONING MAP CHANGE STAFF REPORT

City Council Meeting Date: Council District

December 3, 2019

**Zoning Commission Recommendation:** 

Approval by a vote of 9-0

**Opposition:** Parks of Deer Creek letter submitted

**Support:** Coventry HOA, District 6 Alliance

Owner / Applicant: TFG Burleson LP

Site Location: 11600 – 11800 blocks South Freeway (I-35W)

Acreage: 16.67

Continued

Surplus

Case Manager

Council Initiated

Proposed Use: Industrial

Request: From: "AG" Agricultural

To: "I" Light Industrial

Land Use Compatibility: Requested change is compatible.

Comprehensive Plan Consistency: Requested change is consistent.

Staff Recommendation: Approval

#### Background:

The proposed site is located west of South Freeway (I-35W) and within the Spinks/Huguley Commercial Mixed Use Growth Center. The applicant is requesting to rezone from "AG" Agricultural to "I" Light Industrial for industrial warehouse development. The majority of the property is already zoned "I" Light industrial. This portion was not zoned once it was annexed into the City therefore the default went to "AG" Agricultural zoning.

The City of Fort Worth recently published an Economic Development Strategic Plan which stated four specific outcomes, one of which is "A more sustainable tax base, driven less by residential property valuation and more by commercial and industrial investment".

#### Site Information:

Surrounding Zoning and Land Uses:

North "AG" Agricultural / Oncor Transmission lines, gas well

East "CF" Community Facilities / I-35W

South "I" Light Industrial / vacant

West "A-5" One Family, "I" Light Industrial / single family, vacant, rail road tracks

#### Recent Relevant Zoning and Platting History:

Zoning History: None

#### Public Notification:

300 foot Legal Notifications were mailed on October 23, 2019.

The following organizations were notified: (emailed October 22, 2019)

Organizations Notified	
Coventry HOA*	The Parks of Deer Creek HOA
District 6 Alliance	Streams and Valleys Inc.
Trinity Habitat for Humanity	Burleson ISD
Crowley ISD	

<sup>\*</sup>Closest registered Neighborhood Association

#### Development Impact Analysis:

#### 1. Land Use Compatibility

The applicant is requesting to rezone from "AG" Agricultural to "I" Light Industrial for some type of industrial development. Surrounding land uses consist of Oncor Transmission line, gas well to the north, I-35W to the east, vacant land to the south and single family to the west of the railroad tracks.

As a result, the proposed "I" Light Industrial zoning is compatible at this location.

#### 2. Comprehensive Plan Consistency-Far South

The 2019 Comprehensive Plan designates the subject property as being in the Spinks/Huguley Community Mixed Use Growth Center. The proposed "I" Light Industrial zoning district, is consistent with the following Comprehensive Plan policies.

• Locate large industrial uses along freight lines, highways, or airports within industrial growth centers and other appropriate locations.

Based on conformance with the future land use map and policies stated above, the proposed zoning **is consistent** with the Comprehensive Plan.

#### 3. Economic Development Strategic Plan

The 2017 Economic Development Strategic Plan identified a vision, goals, and strategies in order to facilitate the success and growth of the City of Fort Worth. The below strategies apply to this project:

#### INITIATIVE 1.3. BUSINESS RETENTION & EXPANSION (BRE)

1.3.3.2. Ensure protection for other significant industrial districts with concentrations of manufacturing, transportation, and warehousing businesses that generate heavy truck traffic.

1.3.3.3. Work with the real estate community to preserve strategically located sites within emerging employment/business districts to allow and encourage future development of high-value, high density employment nodes.

#### Attachments:

- Area Zoning Map with 300 ft. Notification Area
- Area Map
- Future Land Use Map
- Aerial Photograph



Applicant: TFG Burleson LP

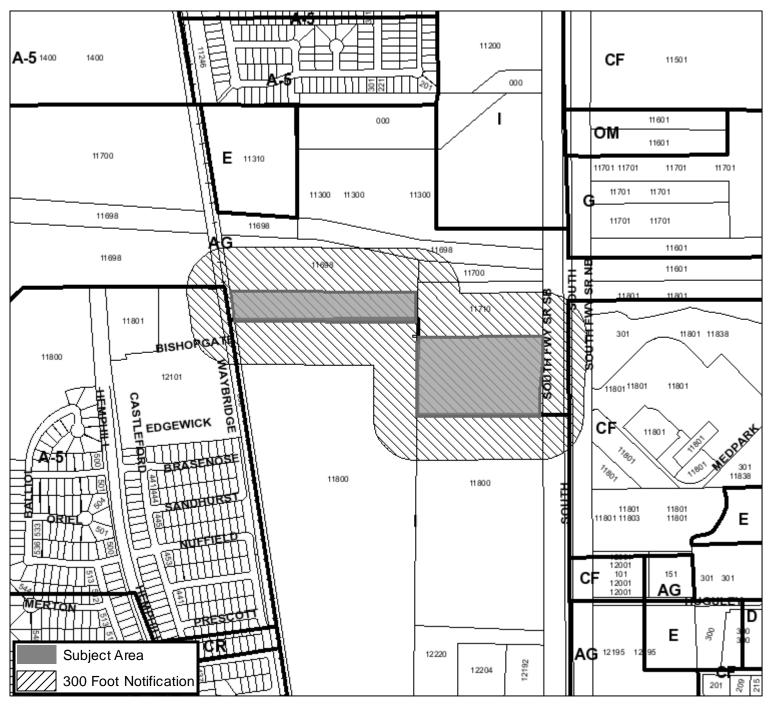
Address: 11600 - 11800 blocks South Freeway (I-35W)

Zoning From: AG Zoning To: I

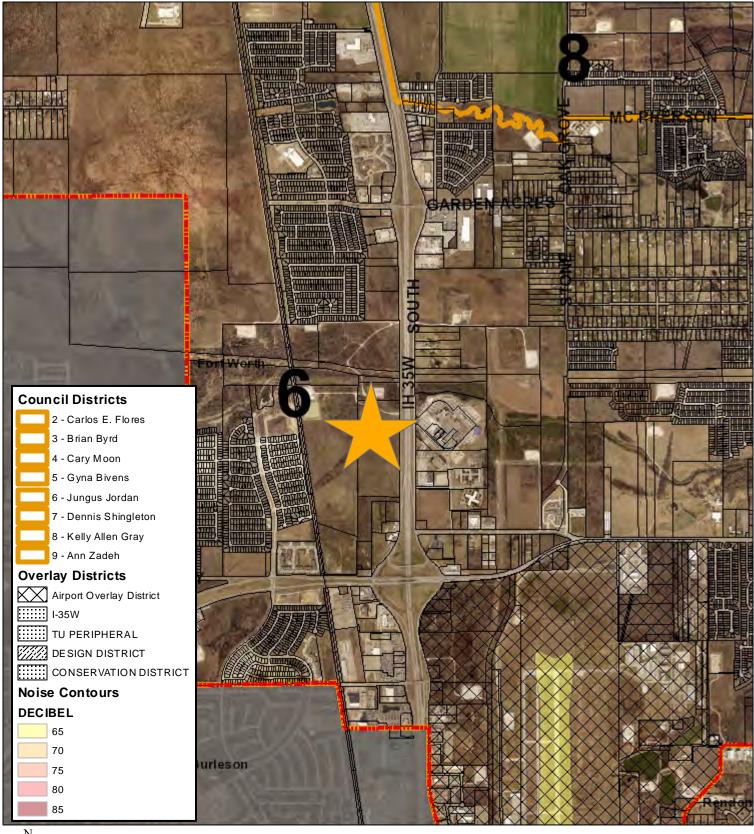
Acres: 16.6756755

Mapsco: 119EF
Sector/District: Far South
Commission Date: 11/13/2019
Contact: 817-392-2495



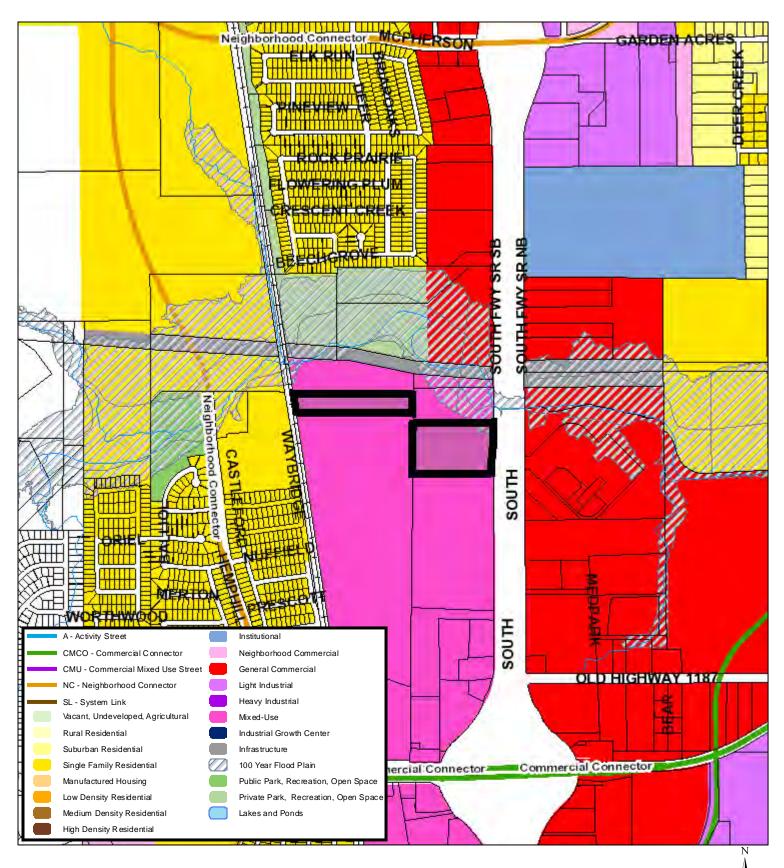








## **Future Land Use**





# **Aerial Photo Map**



