Zoning Staff Report

Date: April 11, 2	2023 Case Ni	umber: ZC-23-030	District (old/new): 8 / 8	
Zoning Map Amendment				
Case Manager:	<u>Alondra Salas-Beltré</u>			
Owner / Applicant:	QJ Development LLC. / DCG Engineering Inc.			
Site Location:	1628 Davis Avenue		Acreage: .28 acres	
Request				
Proposed Use:	Duplex			
Request:	From: "A-5" One-Family			
	To: "B" Two-Family			
		Recommendation		
Land Use Compatibility:		Requested change is compa	atible.	
Comprehensive Plan Consistency:		Requested change is not consistent (technical inconsistency)		
Staff Recommendation:		Approval		
Zoning Commission Recommendation:		Approval by a vote of 6-0		
		Table of Contents		

- 1. Project Description and Background
- 2. Surrounding Zoning and Land Uses
- 3. Recent Zoning History
- 4. Public Notification

FORT WORTH.

- 5. Development Impact Analysis
 - a. Land Use Compatibility
 - b. Comprehensive Plan Consistency
 - c. Economic Development Plan

- 6. Zoning Map with 300 ft. Notification Area
- 7. Area Map
- 8. Future Land Use Map
- 9. Aerial Photograph

Project Description and Background

The subject property is located at the southwest corner of Davis Street and Ash Crescent, within the Neighborhood Empowerment Zone (NEZ) 6 and in Council District 8. The parcel contains two lots that measure approximately 7000 square feet each. The City of Fort Worth brought forward and application to rezone the property to A-5 in 2006. Following the rezoning the property has had several owners, but no development has occurred nor building permits have been issued. No structures were noted on lots in the historical aerials and no issued building permits were found since 2001, reflecting a lack of development interest in the site.

The proposal to rezone this lot would change the current "A-5" zoning allowing one (1) single family dwelling unit to "B" zoning allowing one (1) duplex unit containing two (2) dwelling units. The lots are roughly 7,000 square feet each and can be developed with two (2) attached units. Neither site is large enough to build two (2) detached units. Other "B" standards are 50% maximum building coverage on the lots, approximately 35-foot front yard setback matching setbacks west of the site, 35-foot maximum height, and 2 parking stalls per dwelling unit behind the front building line.

Surrounding Zoning and Land Uses

North "A-5" One-Family / vacant

- East "B" Two-Family / church
- South "B" Two-Family / single-family residence
- West "A-5" One-Family / single-family residence

Recent Zoning History

• No recent rezoning within the last 10 years.

Public Notification

300-foot Legal Notifications were mailed on March 10, 2023 The following organizations were notified: (emailed March 10, 2023)

Organizations Notified				
United Communities Association of South Fort Worth	Morningside NA			
East Fort Worth, Inc.	Streams and Valleys Inc			
Trinity Habitat for Humanity	Southeast Fort Worth Inc			
Fort Worth ISD				

Development Impact Analysis

Land Use Compatibility

The applicant is requesting to change the zoning of this property from "A-5" One-Family District to "B" Two-Family, which would allow for attached duplexes based on the lots' dimensions.

The general surrounding area is primarily zoned "B" two-family, except for the industrial portions along Riverside and a few other scattered properties rezoned by the City to "A-5," including the subject property. Nonetheless, most properties in the immediate vicinity are either vacant or developed with single-family residences.

A transit line runs within a block of the site.

The proposed zoning is compatible with surrounding land uses.

Comprehensive Plan Consistency - Southside

The 2022 Comprehensive Plan currently designates the subject property as Single-Family Residential. This classification is comparable to "A-10", "A-7.5", "A-5", or "AR" zoning. "B" Two-Family zoning for duplexes would be classified as Low Density Residential on the Future Land Use Plan. The difference between Single Family Residential and Low Density Residential is minimal in this location as both have a residential character. duplexes would be slightly more intense than single family residences.

The proposed zoning is not strictly consistent with the land use designation for this area, however the proposed zoning would be in alignment with the following policies of the Comprehensive Plan:

- Promote appropriate infill development of vacant lots within developed areas.
- Promote a variety of housing choices

While the proposed zoning is **not consistent** (technical inconsistency) with the Future Land Use designation, it is in conformance with the Comprehensive Plan policies stated above. Therefore, if this zoning change request is approved, staff recommends that the Future Land Use Map also be updated to reflect this change.

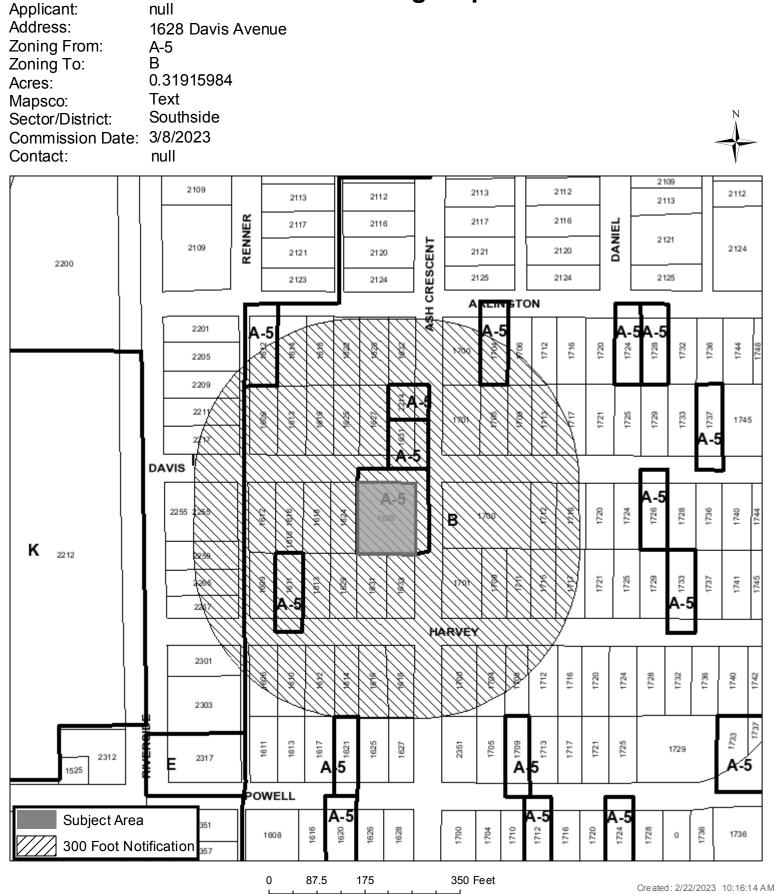
Economic Development Plan

The 2017 Economic Development Strategic Plan identified a vision, goals, and strategies to facilitate the success and growth of the City of Fort Worth. The site is not within any of the six target areas that were studied in depth for their redevelopment potential. The Economic Development Plan does not address housing specifically, and is tailored towards addressing the growth strategies for commercial and industrial properties.



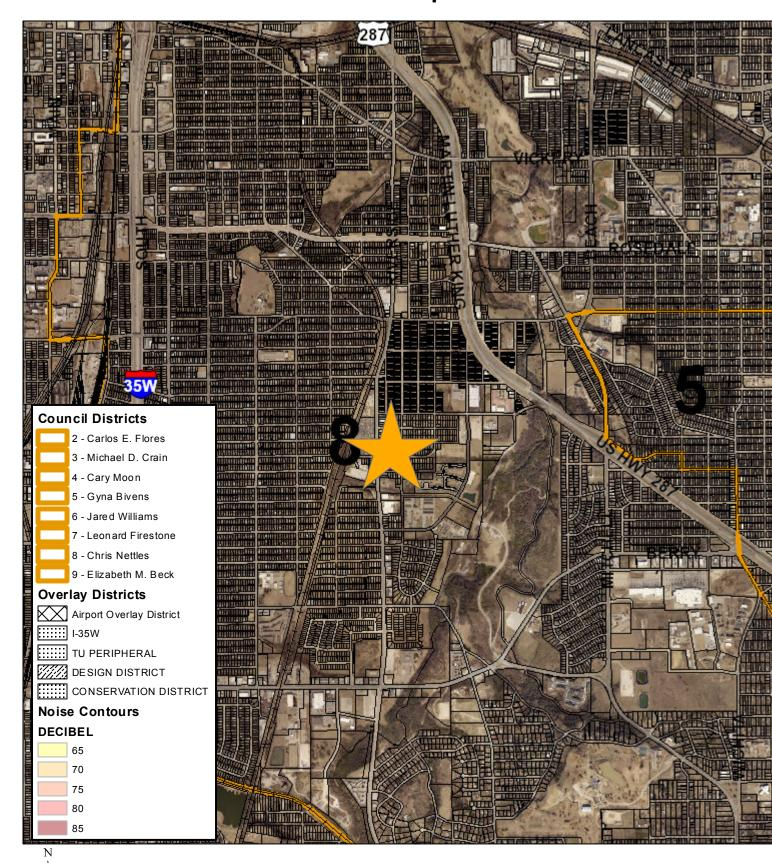
ZC-23-030







ZC-23-030

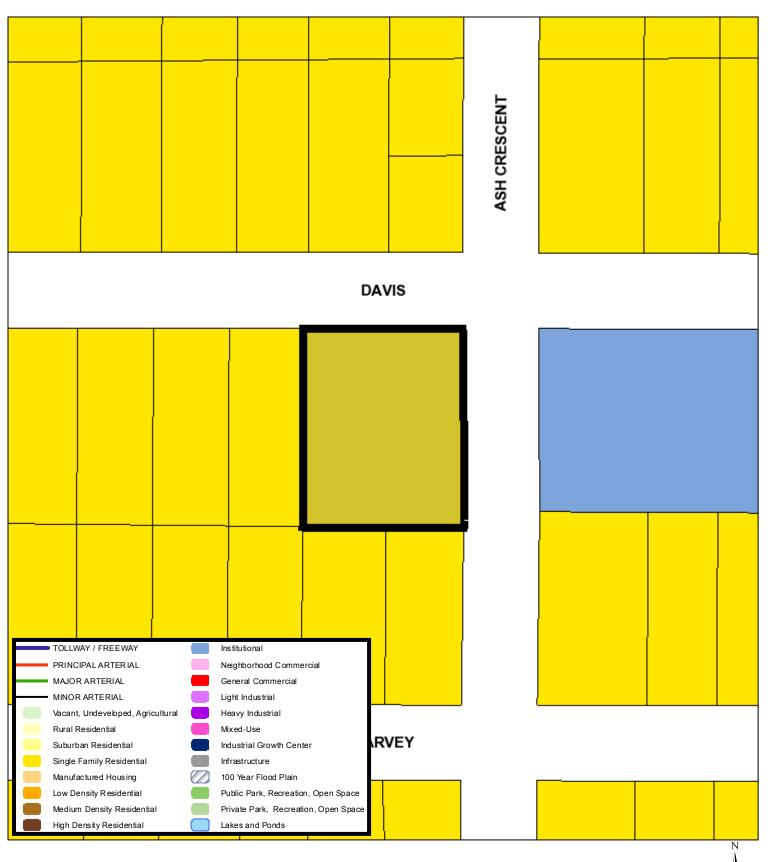


0

FORT WORTH®

ZC-23-030

Future Land Use



A Comprehensive Plan shall not constitute zoning regulations or establish zoning district boundaries. (Texas Local Government Code, Section 213.005.) Land use designations were approved by City Council on March 6, 2018.



ZC-23-030

Aerial Photo Map



N A