

Zoning Staff Report

Date: December 13, 2022 Case Number: ZC-22-151 Council District: 8

Zoning Map Amendment

Case Manager: Alondra Salas-Beltré

Owner / Applicant: Jaime Saucedo

Site Location: 305 S. Chandler Dr. / 3100 E. 4th St. Acreage: .17 acres

Request

Proposed Use: Professional office, barbershop, duplex

Request: From: "A-5" One-family residential

To: "PD/E" Planned Development for a professional office, barbershop and duplex,

site plan waiver requested.

Recommendation

Land Use Compatibility: Requested change is compatible

Comprehensive Plan Consistency: Requested change is not consistent (Technical Inconsistency)

Staff Recommendation: Approval

Zoning Commission Recommendation: Approval by a vote of 8-0

Table of Contents

- 1. Project Description and Background
- 2. Surrounding Zoning and Land Uses
- 3. Recent Zoning History
- 4. Public Notification
- 5. Development Impact Analysis
 - a. Land Use Compatibility

- b. Comprehensive Plan Consistency
- 6. Zoning Map with 300 ft. Notification Area
- 7. Area Map
- 8. Future Land Use Map
- 9. Aerial Photograph

Project Description and Background

The site is at 305 S. Chandler Dr./3100 E. 4th St. there is an existing commercial office and duplex in this lot. The office building faces 4th St., While the duplex is on Chandler St.

As a part of a City initiated rezoning in 2019, this property which was zoned E, was rezoned to A-5 One-family residential. The property owner could prove legal non-conforming for the commercial office but not for the duplex since a two-family residence would not have been allowed use even when the property was zoned commercial. The applicant requests a zoning change from "A-5" one-family residential to "PD/E" for a professional office, barbershop, and duplex to bring the existing uses into compliance.

This case was continued last month to allow the applicant to have conversations with the United Riverside Neighborhood Association to answer the community's questions since they needed to understand the reason for the rezoning.




Figure 1- Aerial View







Surrounding Zoning and Land Uses

North "ER" / Neighborhood Commercial Restricted/ Hair salon

East "A-5" One-family/ Residence

South "FR" General Commercial Restricted / manufacturing

West "CF" Community Facilities / The Grand High Court Heroines of Jericho of Texas

Recent Zoning History

- ZC-19-102 City Initiated rezoning from A-5, B, D, ER, E, E/HC, FR, F, G, I, J, K, and PD 335 to: O-1, A-5, A-5/HC, CF, ER, ER/HC, MU-1, E, FR, I, J, and PD/I with exclusions.
- ZC-15-062 City Initiated for surplus property zoning from "C" Multifamily to "A-5" One-family

Public Notification

300-foot Legal Notifications were mailed on September 23 2022 The following organizations were emailed on September 30, 2022

Organizations Notified			
Riverside Alliance	Vintage Riverside NA	Carter Riverside NA	United Riverside NA*
Tarrant Regional Water	Friends of Riverside Park	East Fort Worth, Inc.	Streams and Valleys
District			Inc
Trinity Habitat for	Oakhurst Alliance of	United Riverside	East Fort Worth
Humanity	Neighbors	Rebuilding Corp Inc	Business Association

^{*} Located closest to this registered Neighborhood Association

Development Impact Analysis

Land Use Compatibility

The surrounding land uses are varied. To the north, there is a hair salon, a single-family residence to the east, a manufacturing facility to the south, and Masonic Lodge to the west. The existing uses in the property are **compatible** with its surroundings.

The proposed zoning is compatible with surrounding land uses.

Comprehensive Plan Consistency – Northeast

The 2022 Comprehensive Plan designates the subject property as Neighborhood Commercial. The proposed zoning change request **is not consistent** (technical inconsistency) with the Comprehensive Plan.



Applicant: Jaime Saucedo

Address: 305 S. Chandler Drive

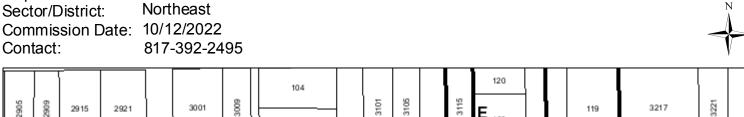
Zoning From:

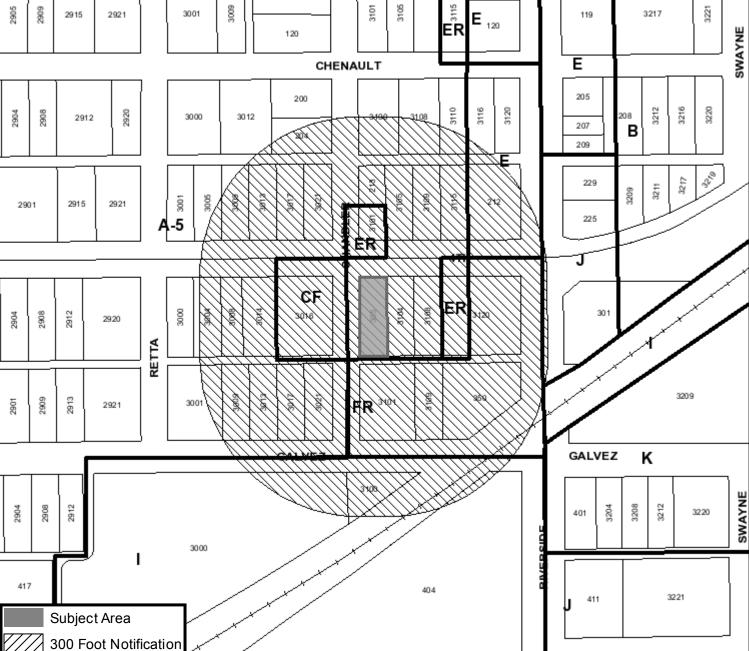
PD/E for professional office, barbershop and duplex Zoning To:

0.17599068 Acres:

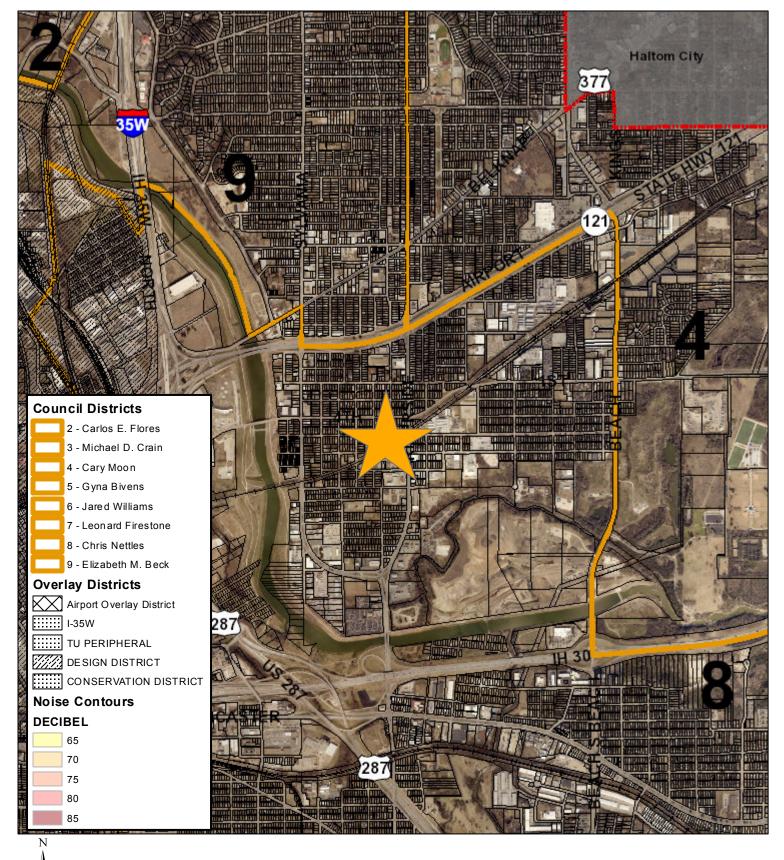
Mapsco: 63V

Commission Date: 10/12/2022



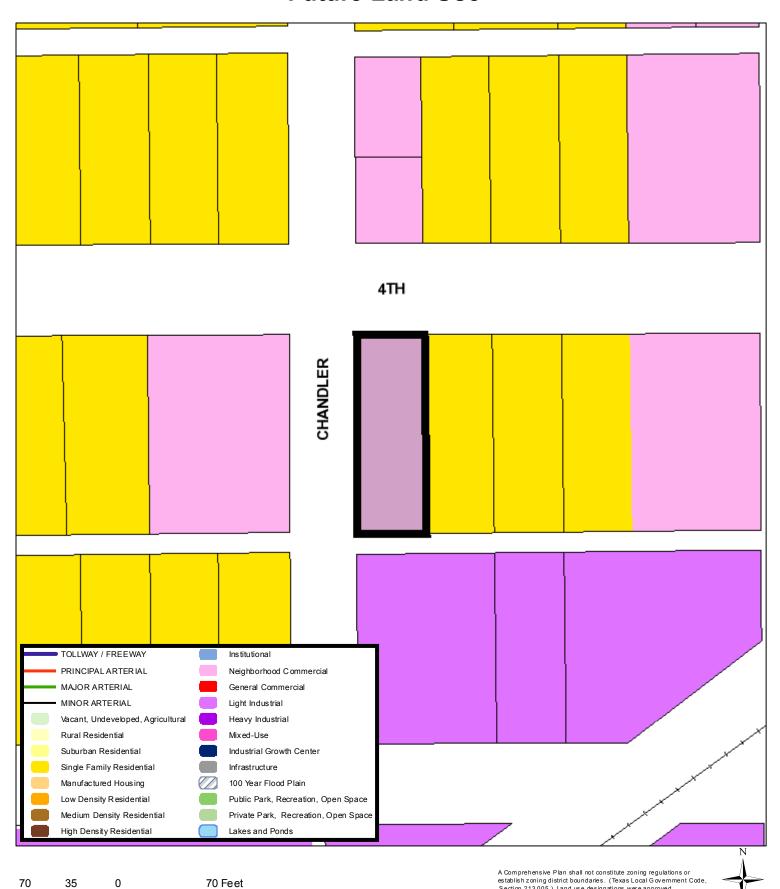








Future Land Use





Aerial Photo Map

