JPH Land Surveying, Inc.

D.F.W. ★ Central Texas ★ West Texas ★ Houston EXHIBIT "____"

PAGE 1 OF 3

AVENUE D DESCRIPTION

FIELD NOTES to that certain tract being a portion of Avenue D (a 60-foot right of way) as dedicated by the plat of Polytechnic Heights Addition (hereinafter referred to as Polytechnic Heights), an addition in the City of



Fort Worth, Tarrant County, Texas, according to the plat thereof recorded in Volume 63, Page 109, Plat Records, Tarrant County, Texas (P.R.T.C.T.); the subject tract, is more particularly described as follows (Bearings are based on Grid North per the Texas Coordinate System of 1983, North Central Zone.):

Beginning at a 5/8 inch rebar found on the north right-of-way line of the said Avenue D, at the southwest corner of the Lot 7, Block 9, of the said Polytechnic Heights;

THENCE NORTH 89°31'44" EAST, with the said north right-of-way line of Avenue D, a distance of 300.00 feet to the southeast corner of Lot 12, Block 9, of the Polytechnic Heights;

THENCE SOUTH 00°17'30" EAST, crossing through the interior of Avenue D, a distance of 60.00 feet to the south right-of-way line of Avenue D, at the northwest corner of Lot 1, Block 14-R, Polytechnic Heights Addition, according to the plat thereof recorded in Cabinet B, Slide 1886, P.R.T.C.T., from which a 1/2 inch rebar found on the south right-of-way line of Avenue E (a 60-foot right of way as dedicated by the plat of Polytechnic Heights), at the northeast corner of Lot 1, Block 15, of the Polytechnic Heights, bears SOUTH 00°17'30" EAST, a distance of 326.52 feet;

THENCE SOUTH 89°31'53" WEST, with the said south right-of-way line of Avenue D, a distance of 344.82 feet to the beginning of a curve to the left (concave northwest) having a radius of 45.00 feet, from which a 5/8 inch rebar found at

Dallas-Fort Worth	Central Texas	West Texas	Houston
785 Lonesome Dove Tr.	1516 E. Palm Valley Blvd., A4	426 Graham Street	11511 Katy Fwy., 515
Hurst, Texas 76054	Round Rock, Texas 78664	Tuscola, Texas 79562	Houston, Texas 77079
(817) 431-4971	(512) 778-5688	(325) 672-7420	(281) 812-2242

the northwest corner of the said Lot 1, Block 14-R, bears SOUTH 89°31'44" WEST, a distance of 155.85 feet;

THENCE

In a northwesterly direction, along the arc of the said curve, and through the interior of Avenue D, an arc length of 72.39 feet (a chord bearing of NORTH 43°26'32" EAST, a chord distance of 64.84 feet) to the end of the curve;

THENCE

NORTH 00°17'30" WEST, continuing through the interior of Avenue D, a distance of 13.29 feet returning to the **Point of Beginning** and enclosing 18,430 square feet.



Jewel Chadd Registered Professional Land Surveyor № 5754 jewel@jphls.com

January 20, 2022

Project № 2020.103.003 – Avenue D Abandonment

Proposal № H2903 (Service 3)

EXHIBIT "_A_" PAGE 3 OF 3 LEGEND OF ABBREVIATIONS P.R.T.C.T. Plat Records of Tarrant County, Texas O.P.R.T.C.T. Official Public Records of Tarrant County, Texas 60' D.R.T.C.T. Deed Records of Tarrant County, Texas POB/POC Point of Beginning/Point of Commencing MONUMENTS / BEARING BASIS Scale: 1'' = 60'O Vertex or common point (not a monument) Monuments are found if not marked MNS or CRS. Bearings are based on Grid North, Texas Coordinate System of BLOCK 9 1983, North Central Zone POLYTECHNIC HEIGHTS ADDITION Distances & areas shown are represented in surface values VOL. 63, PG. 109, P.R.T.C.T. LOT 9 LOT 12 LOT 7 LOT 8 LOT 10 LOT 11 1/2" REBAR ₹ P.O.B. 5/8" REBAR 1/2" REBAR N89°31'44"E 300.00' N00°17'30"W 13.29 AVENUE D 18,430 SQUARE VOL. 63, PG. 109, P.R.T.C.T. FEET 60' R.O.W. \$89°31'44"W 344.82' L=72.39', R=45.00' $\Delta = 092^{\circ}10'24''$ S89°31'44"W 155.85' N43°26'32"E~64.84' LOT 1, BLOCK 14-R POLYTECHNIC HEIGHTS ADDITION CAB. B, SLIDE 1886 P.R.T.C.T. S00°17'30"E 326.52' AVENUE E VOL. 63, PG. 109, P.R.T.C.T. 60' R.O.W. 1/2" REBAR 5/8" REBAR LOT 3 LOT 1 LOT 2 BLOCK 15 POLYTECHNIC HEIGHTS ADDITION VOL. 63, PG. 109, P.R.T.C.T. Jewel Chadd Registered Professional **EXHIBIT SHOWING** Land Surveyor No. 5754 jewel@jphls.com 18,430 SQUARE FEET January 18, 2022 BEING A PORTION OF JPH Job No. AVENUE D 2020.103.003 Texas Wesleyan, Fort Worth, Tarrant **POLYTECHNIC** Co.,TX - Abndmt Ave D.dwg © 2022 JPH Land Surveying, Inc. - All Rights Reserved **HEIGHTS ADDITION** 785 Lonesome Dove Trail, Hurst, Texas 76054 Telephone (817) 431-4971 www.jphlandsurveying.com CITY OF FORT WORTH TBPELS Firm #10019500 DFW-Houston | Central Texas | West Texas TARRANT COUNTY, TEXAS

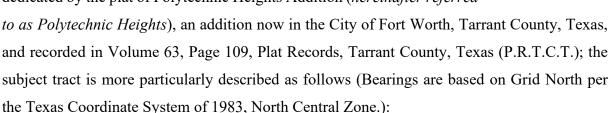
JPH Land Surveying, Inc.

D.F.W. ★ Central Texas ★ West Texas ★ Houston EXHIBIT "____"

PAGE 1 OF 3

AVENUE E DESCRIPTION

FIELD NOTES to that portion of Avenue E (a 60-foot right of way) situated between Nashville Avenue and Binkley Street, said Avenue E was dedicated by the plat of Polytechnic Heights Addition (*hereinafter referred*



BEGINNING at a 1/2 inch rebar found on the east right-of-way line of said Binkley Street (a 60-foot right of way also dedicated by the said plat of Polytechnic Heights), at the northeast corner of the Lot 1, Block 15, Polytechnic Heights;

THENCE SOUTH 89°31'44" WEST, with the south right-of-way line of Avenue E, passing at a distance of 50.21 feet a found 1/2 inch rebar, passing at an additional 50.10 feet a found 5/8 inch rebar, passing at an additional 149.69 feet a found found 1/2 inch pipe, in all, a total distance of 271.86 feet to the intersection of the said south right-of-way line of Avenue E and the southeasterly projection of the west line of Lot 1, Block 14-R, Polytechnic Heights Addition, an addition recorded in Cabinet B, Slide 1886, P.R.T.C.T.;


THENCE NORTH 35°22'16" WEST, through the interior of Avenue E, a distance of 73.79 feet to the southwest corner of said Lot 1, Block 14-R, from which a 5/8 inch rebar found at the northwest corner thereof bears NORTH 35°22'16" WEST, a distance of 324.33 feet;

THENCE NORTH 89°31'44" EAST, with the north right-of-way line of Avenue E, a distance of 314.27 feet to the southeast corner of Lot 1, Block 14-R;

Dallas-Fort Worth	Central Texas	West Texas	Houston
785 Lonesome Dove Tr.	1516 E. Palm Valley Blvd., A4	426 Graham Street	11511 Katy Fwy., 515
Hurst, Texas 76054	Round Rock, Texas 78664	Tuscola, Texas 79562	Houston, Texas 77079
(817) 431-4971	(512) 778-5688	(325) 672-7420	(281) 812-2242

THENCE SOUTH 00°17'30" EAST, with the aforementioned west right-of-way line of Binkley Street, a distance of 60.52 feet returning to the POINT OF BEGINNING and enclosing 17,737 square feet.

Jewel Chadd
Registered Professional
Land Surveyor № 5754
jewel@jphls.com
January 20, 2022
Project № 2020.103.003 – Avenue E Abandonment
Proposal № H2903 (Service 3)



Dallas-Fort Worth	Central Texas	West Texas	Houston
785 Lonesome Dove Tr.	1516 E. Palm Valley Blvd., A4	426 Graham Street	11511 Katy Fwy., 515
Hurst, Texas 76054	Round Rock, Texas 78664	Tuscola, Texas 79562	Houston, Texas 77079
(817) 431-4971	(512) 778-5688	(325) 672-7420	(281) 812-2242




EXHIBIT "B "

PAGE 3 OF 3

LEGEND OF ABBREVIATIONS

P.R.T.C.T. Plat Records of Tarrant County, Texas

O.P.R.T.C.T. Official Public Records of Tarrant County, Texas

D.R.T.C.T. Deed Records of Tarrant County, Texas

POB/POC Point of Beginning/Point of Commencing

MONUMENTS / BEARING BASIS

O Vertex or common point (not a monument)

Monuments are found if not marked MNS or CRS.

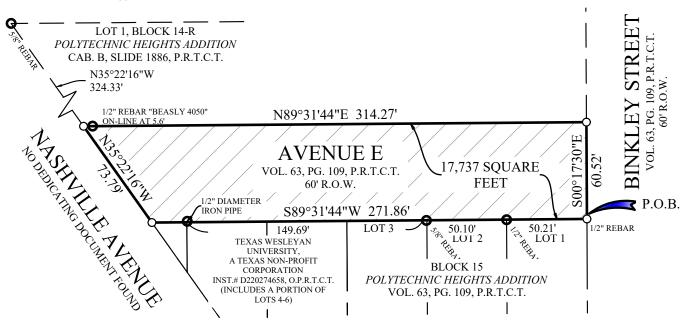
Bearings are based on Grid North, Texas Coordinate System of

1983, North Central Zone

Distances & areas shown are represented in surface values

AVENUE D

VOL. 63, PG. 109, P.R.T.C.T. 60' R.O.W.





Jewel Chadd

Jewel Chadd Registered Professional Land Surveyor No. 5754 jewel@jphls.com January 18, 2022

JPH Job No.

2020.103.003 Texas Wesleyan, Fort Worth, Tarrant Co.,TX - Abndmt Ave E.dwg
© 2022 JPH Land Surveying, Inc. - All Rights Reserved 785 Lonesome Dove Trail, Hurst, Texas 76054
Telephone (817) 431-4971 www.jphlandsurveying.com
TBPELS Firm #10019500
DFW | Central Texas | West Texas | Houston

EXHIBIT SHOWING 17,737 SQUARE FEET

BEING A PORTION OF
AVENUE E
POLYTECHNIC
HEIGHTS ADDITION

CITY OF FORT WORTH TARRANT COUNTY, TEXAS

JPH Land Surveying, Inc.

D.F.W. ★ Central Texas ★ West Texas ★ Houston

EXHIBIT "_____"

PAGE 1 OF 5

NASHVILLE AND ALLEY DESCRIPTION



FIELD NOTES to that certain tract being of a 16-foot alley as dedicated by the plat of Polytechnic Heights Addition (*hereinafter referred to as Polytechnic Heights*), an addition in the City of Fort Worth, Tarrant

County, Texas, according to the plat thereof recorded in Volume 63, Page 109, Plat Records, Tarrant County, Texas (P.R.T.C.T.), together with a portion of Nashville Avenue; the subject tract, is more particularly described as follows (Bearings are based on Grid North per the Texas Coordinate System of 1983, North Central Zone.):

Commencing on the north right-of-way line of Avenue E (a 60-foot right of way as dedicated by the plat of Polytechnic Heights Addition, an addition in the City of Fort Worth, Tarrant County, Texas, according to the plat thereof recorded in Volume 63, Page 109, Plat Records, Tarrant County, Texas (P.R.T.C.T.), at the southwest corner of Lot 1, Block 14-R, Polytechnic Heights Addition, according to the plat thereof recorded in Cabinet B, Slide 1886, P.R.T.C.T., from which a 5/8 inch rebar found at the northwest corner of Lot 1, Block 14-R, NORTH 35°22'16" WEST, a distance of 324.33 feet; **THENCE** SOUTH 35°22'16" EAST, a distance of 24.83 feet to the **Point of Beginning**;

THENCE

SOUTH 35°22'16" EAST, crossing through the interior of the said Avenue E, passing at a distance of 48.96 feet the south right-of-way line of Avenue E, being the northwest corner of a tract described in deed to the Texas Wesleyan University, a non-profit corporation, recorded under Instrument Number D220274658, Official Public Records, Tarrant County, Texas (O.P.R.T.C.T.), from which a 1/2 inch diameter iron pipe found at the northwest corner of the said Lot 6 bears NORTH 89°31'44" EAST, a distance of 21.86 feet, and continuing on the said course, now with the southwest line of the said Texas Wesleyan University tract, being described as the northeasterly right-of-way line of the Nashville Avenue, in all, a total distance of 201.37 feet to the south west corner of the Texas Wesleyan University tract, on the north line of the said 16-foot alley;

THENCE

NORTH 89°31'44" EAST, with the said north line of the 16-foot alley, a distance of 184.27 feet to a 1/2 inch rebar found on the west line of Binkley Street (a 60-foot right of way as dedicated by the plat of Polytechnic Heights), at the southeast corner of Lot 1, Block 15, per plat of Polytechnic Heights;

Dallas-Fort Worth	Central Texas	West Texas	Houston
785 Lonesome Dove Tr.	1516 E. Palm Valley Blvd., A4	426 Graham Street	11511 Katy Fwy., 515
Hurst, Texas 76054	Round Rock, Texas 78664	Tuscola, Texas 79562	Houston, Texas 77079
(817) 431-4971	(512) 778-5688	(325) 672-7420	(281) 812-2242

THENCE SOUTH 00°17'30" EAST, with the west right-of-way line of Binkley Street, a distance of 16.00 feet to a 1/2 inch rebar found at the northeast corner of Lot 12 Block 15, per plat of Polytechnic Heights;

THENCE SOUTH 89°31'44" WEST, with the south line of the 16-foot alley, a distance of 190.00 feet to the northwest corner of the tract described in the deed to Clifton Douglas and wife, Zonia M. Douglas, recorded in Volume 12069, Page 2083, Deed Records, Tarrant County, Texas (D.R.T.C.T.), called to be on the northeasterly right-of-way line of the said Nashville Avenue;

THENCE SOUTH 36°06'24" EAST, with the northeasterly right-of-way line of Nashville Avenue, passing at a distance of 129.19 feet the northwest corner of the tract described in the Right of Way Deed to the City of Fort Worth, Texas, recorded in Volume 1281, Page 183, D.R.T.C.T., and continuing on the said course, in all, a total distance of 153.80 feet to the southeast corner of Lot 10, Block 15, per plat of Polytechnic Heights, being on the north right-of-way line of Rosedale Avenue (a variable width right-of-way as dedicated by the plat of Polytechnic Heights);

THENCE SOUTH 89°31'44" WEST, with the said north right-of-way line of Rosedale Avenue, a distance of 58.00 feet to the southeast corner of the tract described in the deed to the City of Fort Worth, recorded in Volume 698, Page 479, D.R.T.C.T., called to be on the west line of Nashville Avenue;

THENCE NORTH 35°55'19" WEST, with the west line of Nashville Avenue, a distance of 153.45 feet to the northeast corner of the City of Fort Worth tract, on the said south line of the 16-foot alley;

THENCE SOUTH 89°31'44" WEST, with the south line of the 16-foot alley, a distance of 52.61 feet to the east right-of-way line of Thrall Street (a 60-foot right of way as dedicated by the plat of Polytechnic Heights);

THENCE NORTH 00°17'16" WEST, with the said east right-of-way line of Thrall Street, a distance of 16.00 feet to southwest corner of Lot 6, Block 15 per plat of Polytechnic Heights;

THENCE NORTH 89°31'44" EAST, with the north line of the 16-foot alley, a distance of 41.16 feet to the southeast corner of a tract described in the deed to the City of

Dallas-Fort Worth	Central Texas	West Texas	Houston
785 Lonesome Dove Tr.	1516 E. Palm Valley Blvd., A4	426 Graham Street	11511 Katy Fwy., 515
Hurst, Texas 76054	Round Rock, Texas 78664	Tuscola, Texas 79562	Houston, Texas 77079
(817) 431-4971	(512) 778-5688	(325) 672-7420	(281) 812-2242

Fort Worth, recorded in Volume 848, Page 429, D.R.T.C.T., called to be on the west right-of-way line of Nashville Avenue;

THENCE NORTH 35°55'19" WEST, with west line of the Nashville Avenue, a distance

of 70.66 feet to the north corner of the City of Fort Worth tract, on the east right-

of-way line of Thrall Street;

THENCE NORTH 00°17'30" WEST, with east right-of-way line of Thrall Street a

distance of 107.59 feet returning to the **Point of Beginning** and enclosing 20,384

feet.

Jewel Chadd Registered Professional Land Surveyor № 5754 jewel@jphls.com February 14, 2022

Project N 2020.103.003 – Nashville Ave Abandonment

Proposal № DFW4802 (Service 4)



EXHIBIT " C " PAGE 4 OF 5


LEGEND OF ABBREVIATIONS

P.R.T.C.T. Plat Records of Tarrant County, Texas

O.P.R.T.C.T. Official Public Records of Tarrant County, Texas

D.R.T.C.T. Deed Records of Tarrant County, Texas

POB/POC Point of Beginning/Point of Commencing



TEXAS WESLEYAN UNIVERSITY

1/2" REBAR

LOT 1

INST.# D221214999, O.P.R.T.C.T. (LOT 1)

INST.# D209146177. O.P.R.T.C.T. (LOT 2)

VOL. 13786, PG. 168, D.R.T.C.T. (LOT 3)

****1/2" REBAR

- L2

1/2" REBAR

MONUMENTS / BEARING BASIS

O Vertex or common point (not a monument)

Monuments are found if not marked MNS or CRS.

Bearings are based on Grid North, Texas Coordinate System of 1983, North Central Zone

Distances & areas shown are represented in surface values

1/2" REBAI

LOT 2

LOT 1, BLOCK 14-R POLYTECHNIC HEIGHTS ADDITION CAB. B, SLIDE 1886, P.R.T.C.T.

AVENUE D

VOL. 63, PG. 109, P.R.T.C.T.

60' R.O.W.

N35°22'16"W 324.33'

STREET

1/2" REBAR "BEASLY 4050" ON-LINE AT 5.6'

S35°22'16"E 24.83' AVENUE E P.O.B. VOL. 63, PG. 109, P.R.T.C.T. N89°31'44"E 21.86' 1/2" DIAMETER IRON PIPE N00°17'30"W 107.

60' R.O.W.

TEXAS WESLEYAN UNIVERSITY A TEXAS NON-PROFIT CORPORATION INST.# D220274658, O.P.R.T.C.T.

(INCLUDES A PORTION OF LOTS 4-6)

LOT 3

5/8" REBAR

BLOCK 15 POLYTECHNIC HEIGHTS ADDITION VOL. 63, PG. 109, P.R.T.C.T.

-20,384 SQUARE FEET MATCH LINE N89°31'44"E 184.27 1/2" REBAR CITY OF 16' ALLEY FORT WORTH VOL. 848, PG. 429 D.R.T.C.T. S89°31'44"W 190.00' L6 LOT 7



JPH Job No. 2020.103.003 Tx Wslyn-FW-Tarrant-TX-Abnd Nshvll.dwg

© 2022 JPH Land Surveying, Inc. - All Rights Reserved 785 Lonesome Dove Trail, Hurst, Texas 76054 Telephone (817) 431-4971 www.jphlandsurveying.com TBPELS Firm #10019500

DFW | Central Texas | West Texas | Houston

EXHIBIT SHOWING 20,384 SQUARE FEET

BEING A PORTION OF A 16-FOOT ALLEY,

POLYTECHNIC HEIGHTS ADDITION

TOGETHER WITH A PORTION OF

NASHVILLE AVENUE

SITUATED IN THE CITY OF FORT WORTH TARRANT COUNTY, TEXAS

Line Data Table		
Line #	Bearing	Distance
L1	S35°22'16"E	48.96'
L2	S00°17'30"E	16.00'
L3	S36°06'24"E	153.80'
L4	S89°31'44"W	58.00'
L5	N35°55'19"W	153.45'
L6	S89°31'44"W	52.61'
L7	N00°17'16"W	16.00'
L8	N89°31'44"E	41.16'
L9	N35°55'19"W	70.66'
L10	S36°06'24"E	129.19'

EXHIBIT "

PAGE 5 OF 5

LEGEND OF ABBREVIATIONS

P.R.T.C.T. Plat Records of Tarrant County, Texas

O.P.R.T.C.T. Official Public Records of Tarrant County, Texas

D.R.T.C.T. Deed Records of Tarrant County, Texas

POB/POC Point of Beginning/Point of Commencing

60' Scale: 1'' = 60'

MONUMENTS / BEARING BASIS

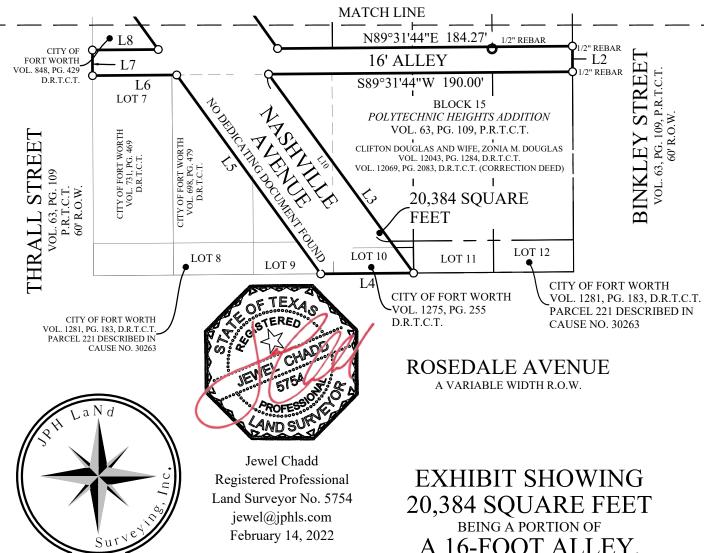
O Vertex or common point (not a monument)

Monuments are found if not marked MNS or CRS.

Bearings are based on Grid North, Texas Coordinate System of

1983, North Central Zone

Distances & areas shown are represented in surface values



JPH Job No. 2020.103.003 Tx Wslyn-FW-Tarrant-TX-Abnd Nshvll.dwg

© 2022 JPH Land Surveying, Inc. - All Rights Reserved 785 Lonesome Dove Trail, Hurst, Texas 76054 Telephone (817) 431-4971 www.jphlandsurveying.com TBPELS Firm #10019500

DFW | Central Texas | West Texas | Houston

A 16-FOOT ALLEY, **POLYTECHNIC HEIGHTS ADDITION** TOGETHER WITH A PORTION OF

NASHVILLE AVENUE

SITUATED IN THE CITY OF FORT WORTH TARRANT COUNTY, TEXAS