

Zoning Commission

Date: March 8, 2022 Cas		se Number: ZC-21-211	Council District: 9	
Zoning Map Amendment				
Case Manager:	Sevanne Steiner			
<i>Owner / Applicant:</i>	MTU Hospitality, LLC / Estacado LLC, - Matt Peterson			
Site Location:	2100 & 2120 W. Rosedale Street and 1005 Jerome Street Acreage: 2.458			
Request				
Proposed Use:	Unknown – Urban Design Fixability			
Request:	From: "G" Intensive Commercial			
	To: "NS-T5" Near Southside Form Based Code District			
		Recommendation		
Land Use Compatibility:		Requested change is compatible.		
Comprehensive Plan Consistency:		Requested change is consistent.		
Staff Recommendation:		Approval		
Zoning Commission Recommendation:		Approval by a vote of 6-0		
		Table of Contents		

- 1. Project Description and Background
- 2. Surrounding Zoning and Land Uses
- 3. <u>Recent Zoning History</u>
- 4. Public Notification
- 5. <u>Development Impact Analysis</u>
 - a. Land Use Compatibility
 - b. Comprehensive Plan Consistency
 - c. Economic Development Plan

- 6. Area Zoning Map with 300 ft. Notification Area
- 7. Area Map
- 8. Future Land Use Map
- 9. Aerial Photograph

Project Description and Background

The property is located on the north side of W. Rosedale Street between Jerome Street and the railroad. It is located east of the Midtown development and north the Mistletoe Heights Historic District. The applicant is proposing to rezone the property from "G" General Commercial to "NS-T5" Near Southside Form Based Code District.

Surrounding Zoning and Land Uses

North: Railroad/ Interstate 30 East: PD 558 / Midtown- Hotel and Restaurants South: "B" HC – Two Family Historic / Single family residential – Historic District West: "NS-T5I" Near Southside Form Based Code - industrial/ Medical offices and uses

Recent Zoning History

• None

Public Notification

300-foot Legal Notifications were mailed on 11.23.21 The following organizations were notified: (emailed 11.21.2021)

Organizations Notified		
Fort Worth Downtown Neighborhood	Alliance Sunset Terrace NA	
Mistletoe Heights NA *	Fairmount NA	
Near Southside, Inc.	Tarrant Regional Water District	
Streams and Valleys Inc	Trinity Habitat for Humanity	
Cultural District Alliance	Fort Worth ISD	
Fort Worth Downtown Neighborhood	Sunset Terrace NA	
Alliance		

* This Neighborhood Association is located closest to the subject property"

Development Impact Analysis

Land Use Compatibility

The properties to the east and west are hotel, medial offices and uses, and retail restaurants. The properties to the south are single family residents; however, they are bounded by Rosedale.

The proposed zoning is **compatible** with surrounding land uses.

The 2021 Comprehensive Plan currently designates the subject property as mixed use.

The proposed zoning is consistent with the land use designations for this area, and aligns with the following policies of the Comprehensive Plan:

- Promote commercial, mixed-use, and urban residential development within the Near Southside, Near Southeast, La Gran Plaza, and Downtown Mixed-Use Growth Centers.
- Attract high quality freeway commercial development along the interstate highways.
- Reinforce medical institutions by providing opportunities for expansion.
- Encourage office and high-density residential uses which will support area commercial uses.
- Stimulate the redevelopment of the Hemphill Street, Berry Street, Evans Avenue, 8th Avenue/Cleburne Road/McCart Avenue, Pennsylvania Avenue, Magnolia Avenue, Rosedale Street, Seminary Drive, and South Riverside Drive commercial districts

Based on conformance with the policies stated above, the proposed zoning is **consistent** with the Comprehensive Plan.

Economic Development Plan

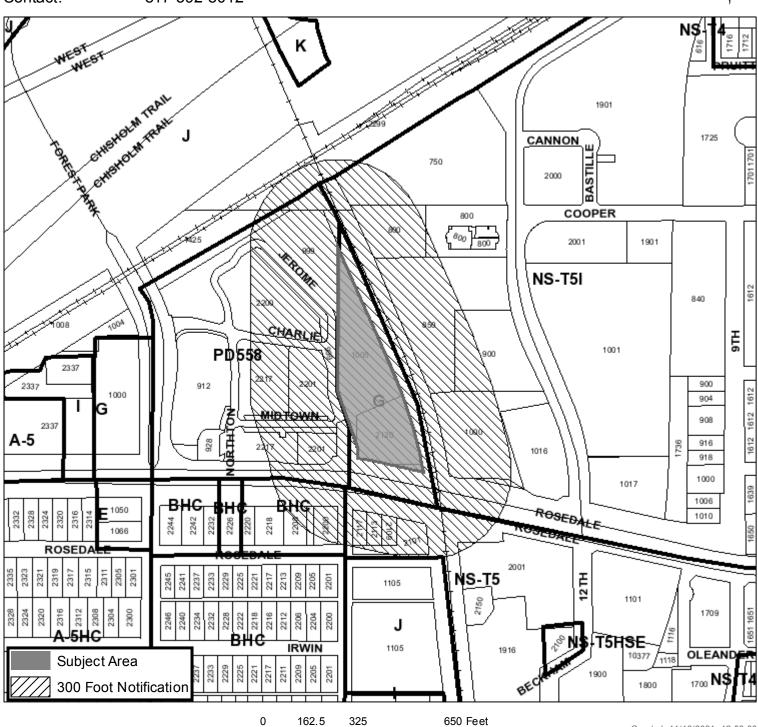
The 2018 Economic Development Strategic Plan identified a vision, goals, and strategies to facilitate the success and growth of the City of Fort Worth. The below recommendations apply to this project:

• Enhance and expand the Near Southside's role as a medical innovation district and position it to become the most livable medical district in the US.



Area Zoning Map

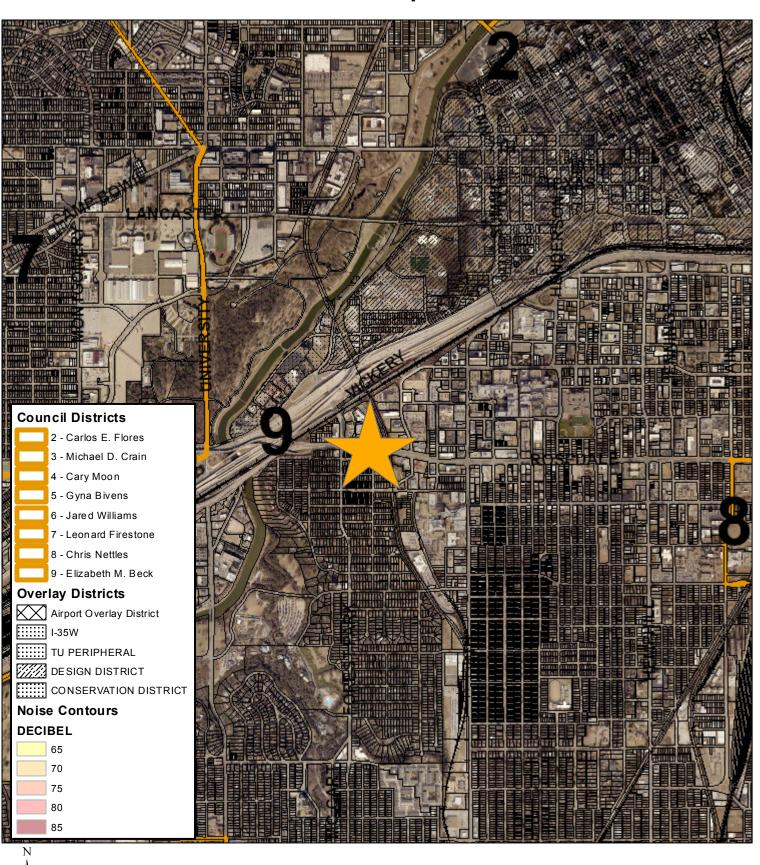
Applicant:	MTV Hospitality LLC
Address:	2100 & 2120 W. Rosedale Street, 1005 Jerome Street
Zoning From:	G
Zoning To:	NS-T5
Acres:	2.45598085
Mapsco:	76L
Sector/District:	Southside
Commission Date:	12/8/2021
Contact:	817-392-8012



4



ZC-21-211



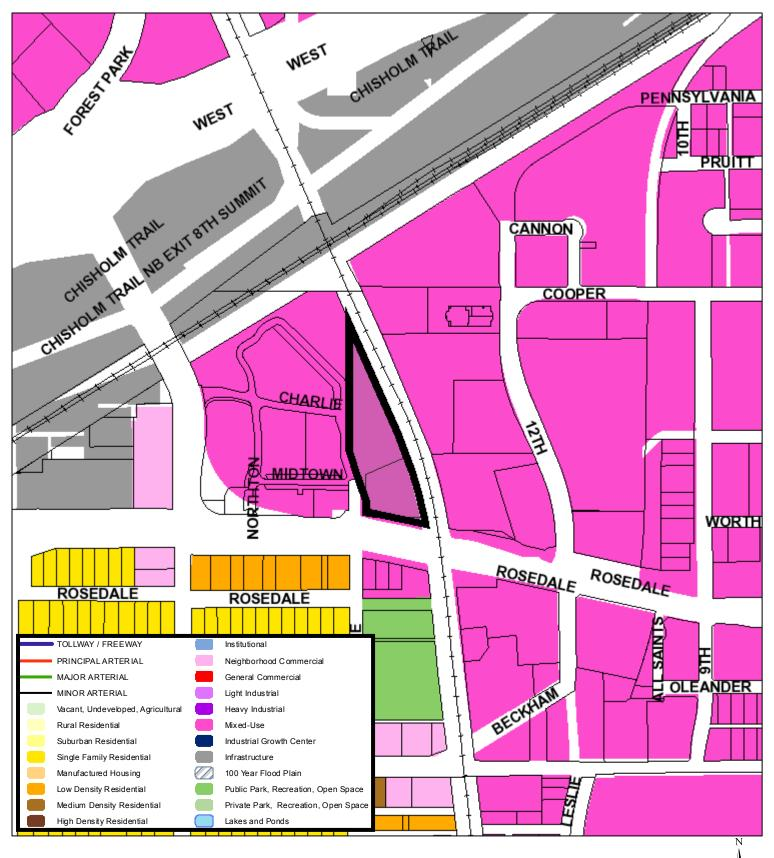
0

4,000 Feet



ZC-21-211

Future Land Use



A Comprehensive Plan shall not constitute zoning regulations or establish zoning district boundaries. (Texas Local Government Code, Section 213.005.) Land use designations were approved by City Council on March 6, 2018.



ZC-21-211

Aerial Photo Map

