

# Zoning Staff Report

Date: December 14, 2021 Case Number: ZC-21-189 Council District: 5

# **Zoning Map Amendment**

Case Manager: Stephen Murray

Owner / Applicant: Mt. Moriah Missionary Baptist Church

Site Location: 1401 Meadow Lane Terrace Acreage: 4.23 acres

### Request

**Proposed Use:** Church and Day Care

**Request:** From: "A-5" One-Family

To: "CF" Community Facilities

#### Recommendation

Land Use Compatibility: Requested change is compatible

Comprehensive Plan Consistency: Requested change is consistent

Staff Recommendation: Approval

**Zoning Commission Recommendation:** Approval by a vote of 7-0

#### Table of Contents

- 1. Project Description and Background
- 2. Surrounding Zoning and Land Uses
- 3. Recent Zoning History
- 4. Public Notification
- 5. Development Impact Analysis
  - a. Land Use Compatibility
  - b. Comprehensive Plan Consistency

- 6. Area Zoning Map with 300 ft. Notification Area
- 7. Area Map
- 8. Future Land Use Map
- 9. Aerial Photograph

#### Project Description and Background

The applicant is proposing to add a daycare use within an existing church. Their current zoning, "A-5" One-Family, would allow the proposed use under a CUP. However, the applicant opted to amend the zoning to "CF" Community Facilities, which allows both church and day care uses by right. CF is an appropriate zoning category at this location.

## Surrounding Zoning and Land Uses

North "C" Medium Density Multifamily / IH-30, single-family

East "C" Medium Density Multifamily / Multifamily

South "A-5" One-Family / single-family West "A-5" One-Family / single-family

## **Recent Zoning History**

• None

#### **Public Notification**

300-foot Legal Notifications were mailed on October 22, 2021. The following organizations were emailed on October 25, 2021.:

Organizations Notified	
Historic Randol's Mill Valley Alliance, Inc.	Neighborhoods of East Fort Worth
John T White NA	Ryanwood NA*
East Fort Worth, Inc.	Streams and Valleys Inc
East Fort Worth Business Association	Fort Worth ISD

<sup>\*</sup> Located closest to this registered Neighborhood Association

# **Development Impact Analysis**

#### Land Use Compatibility

The zoning is currently "A-5" One-Family and the applicant would like to change the zoning to "CF" Community Facilities to allow a day care to operate within and on the property of the existing church. Surrounding uses consist of single-family and IH-30 to the north, multifamily to the east with and single-family both south and west. The proposed zoning **is compatible** with surrounding land uses.

#### Comprehensive Plan Consistency – Eastside

The 2021 Comprehensive Plan currently designates the subject property as institutional. The proposed zoning is consistent with the land use designations for this area, and aligns with the following policies of the Comprehensive Plan:

• Encourage new development adjacent and connected to previously developed or platted areas in order to utilize existing utility and road infrastructure and services, thereby optimizing public and private investments and discouraging sprawl development.

The proposed zoning is **consistent** with the Comprehensive Plan.



Area Zoning Map

Mt. Moriah Missionary Baptist Church

Applicant:

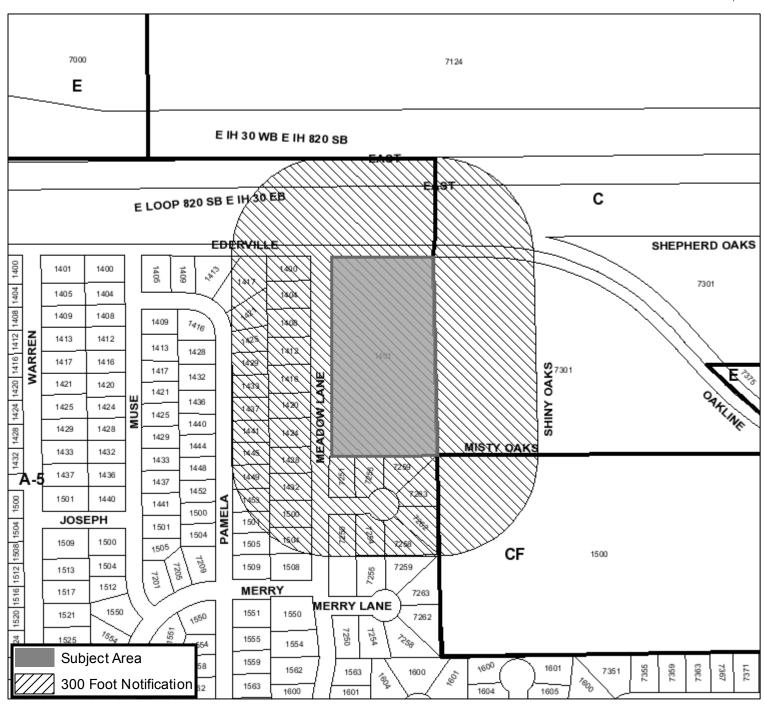
Address: 1401 Meadow Lane Terrace

Zoning From: A-5 CF Zoning To:

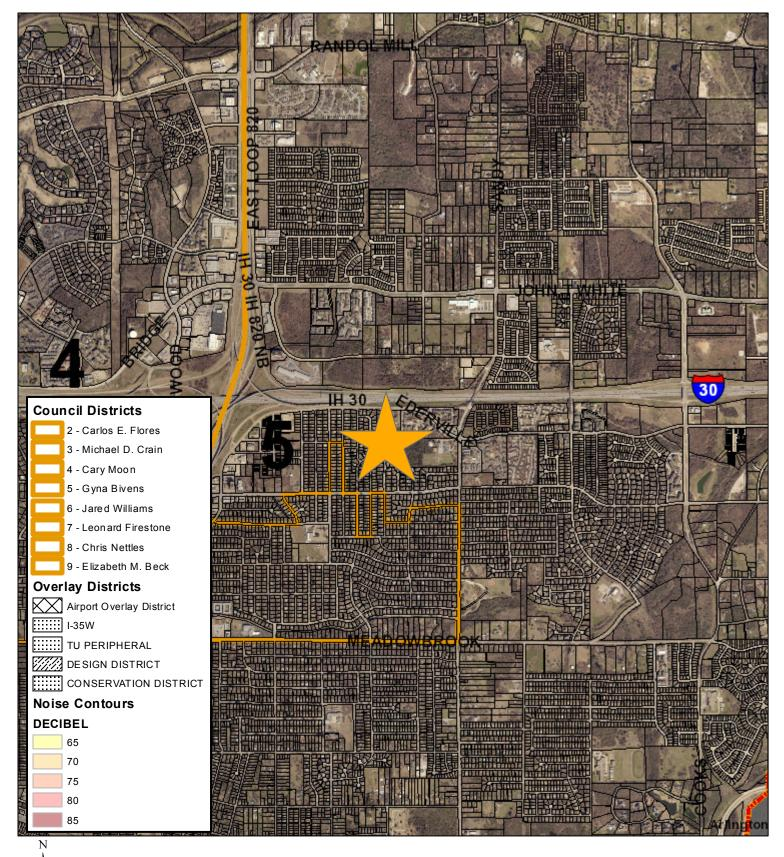
4.23596484 Acres:

Mapsco: 66X Eastside Sector/District: Commission Date: 11/10/2021 Contact: 817-392-6329



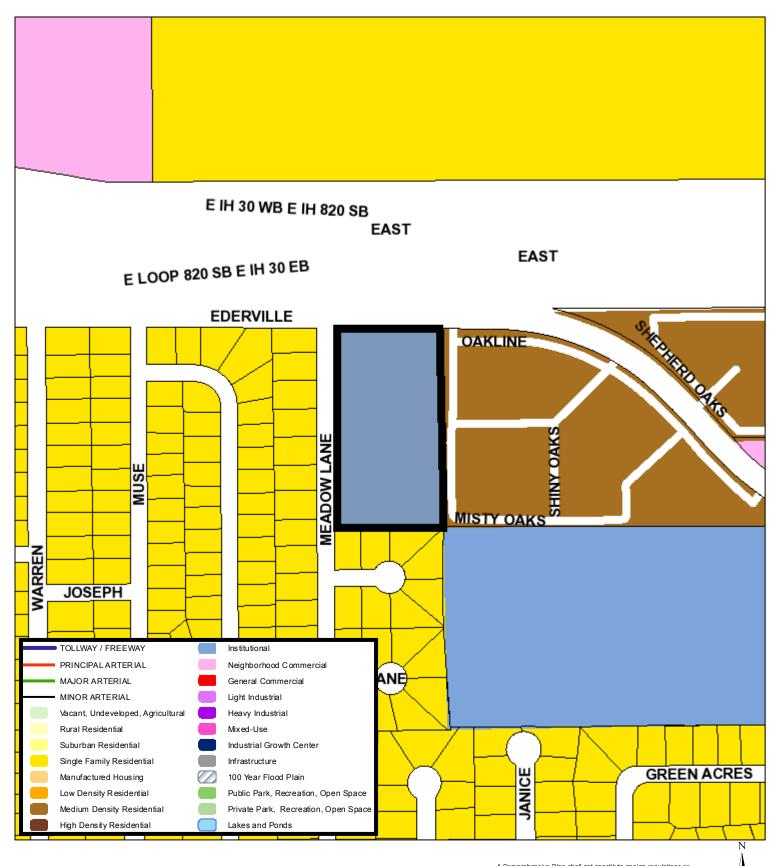








# **Future Land Use**



280 Feet

280

140



# **Aerial Photo Map**

