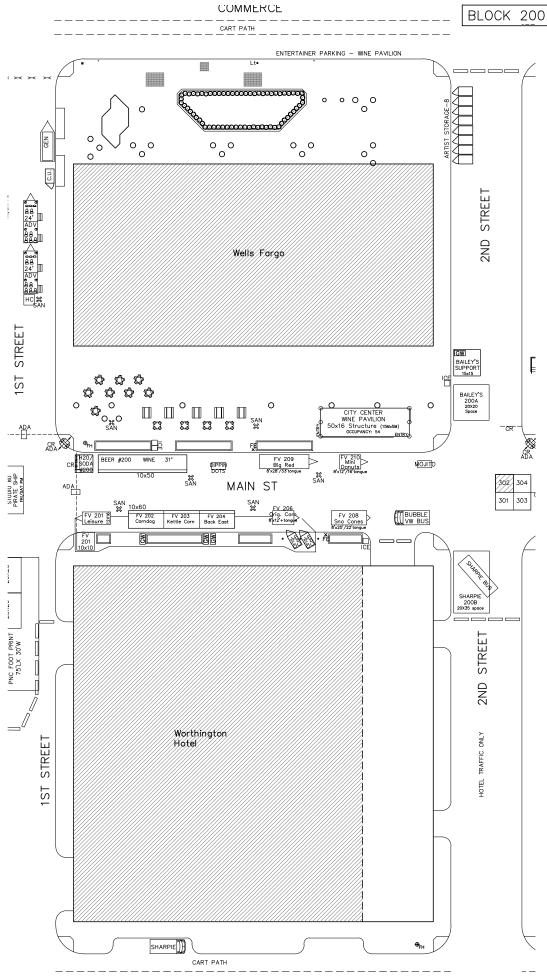


HOUSTON



ESTIV ΔΙ VERSION VII - 03.28.2024 VERSION VIII - 04.08.2024 LOAD-IN - 04.12.2024 VERSION - 11.06.2023 VERSION I VERSION II VERSION IV VERSION V VERSION VI - 02.12.2024 - 02.23.2024 - 03.12.2024 - 03.18.2024 - 03.22.2024

STREET CLOSURE THIS BLOCK

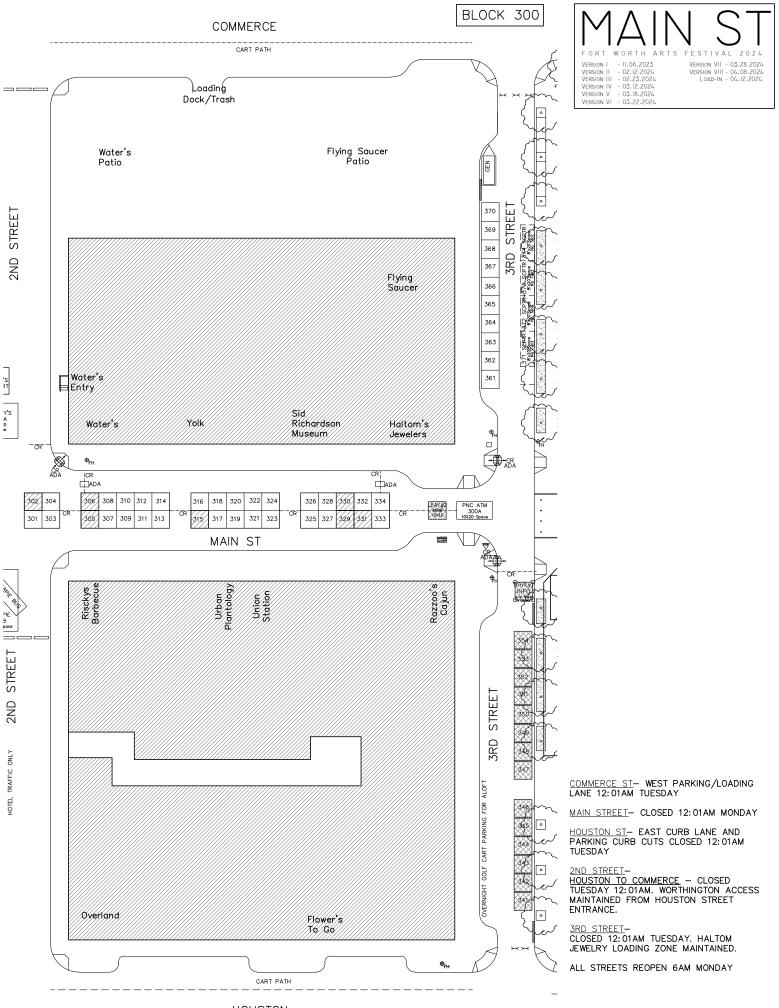
COMMERCE ST- WEST PARKING/LOADING/TRAFFIC CLOSED 12:01AM TUESDAY

MAIN STREET- CLOSED 12:01AM MONDAY

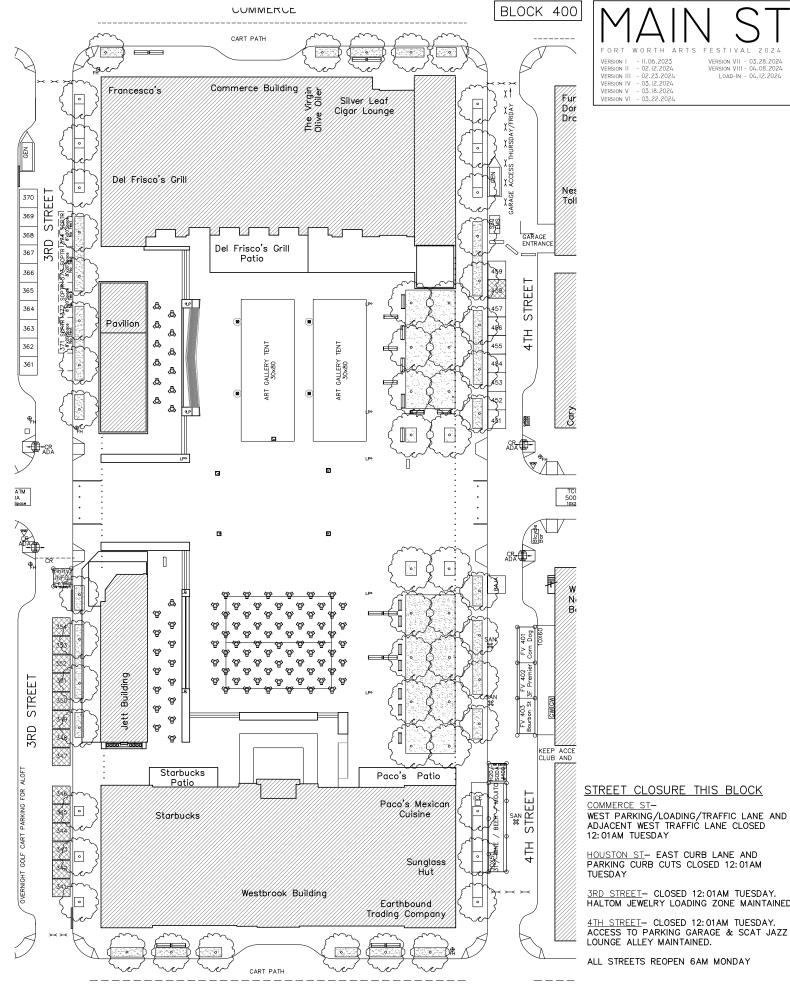
HOUSTON ST- EAST CURB LANE AND PARKING CURB CUTS CLOSED 12:01AM TUESDAY

<u>1ST STREET</u>- CLOSED 12:01AM TUESDAY HOUSTON TO COMMERCE. ACCESS TO WORTHINGTON PARKING GARAGE MAINTAINED

2ND_STREET-HOUSTON TO COMMERCE - CLOSED TUESDAY 12:01AM. WORTHINGTON ACCESS MAINTAINED FROM HOUSTON STREET ENTRANCE.



HOUSTON




HOUSTON


HOUSTON ST- EAST CURB LANE AND PARKING CURB CUTS CLOSED 12:01AM

<u>3RD STREET</u>- CLOSED 12:01AM TUESDAY. HALTOM JEWELRY LOADING ZONE MAINTAINED.

 $\underline{\rm 4TH}$ STREET- CLOSED 12:01AM TUESDAY. ACCESS TO PARKING GARAGE & SCAT JAZZ LOUNGE ALLEY MAINTAINED.




HOUSTON



E S T

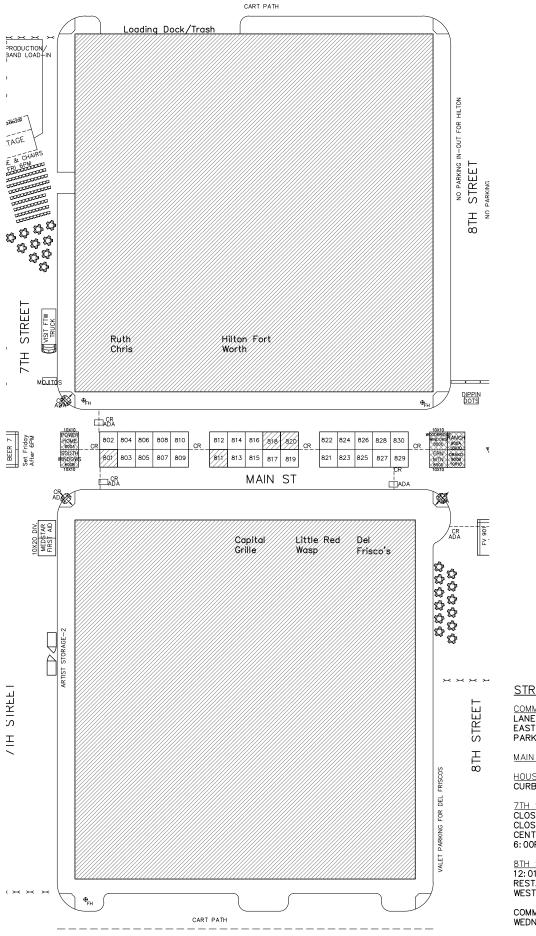


HOUSTON









STREET CLOSURE THIS BLOCK

COMMERCE ST- WEST PARKING/LOADING/TRAFFIC LANE CLOSED 12:01AM TUESDAY. EAST PARKING LANE FROM 8TH-9TH FOR TRUCK PARKING CLOSED 12:01AM TUESDAY.

MAIN STREET- CLOSED 12:01AM MONDAY

HOUSTON ST- EAST CURB LANE AND PARKING CURB CUTS CLOSED 12:01AM TUESDAY

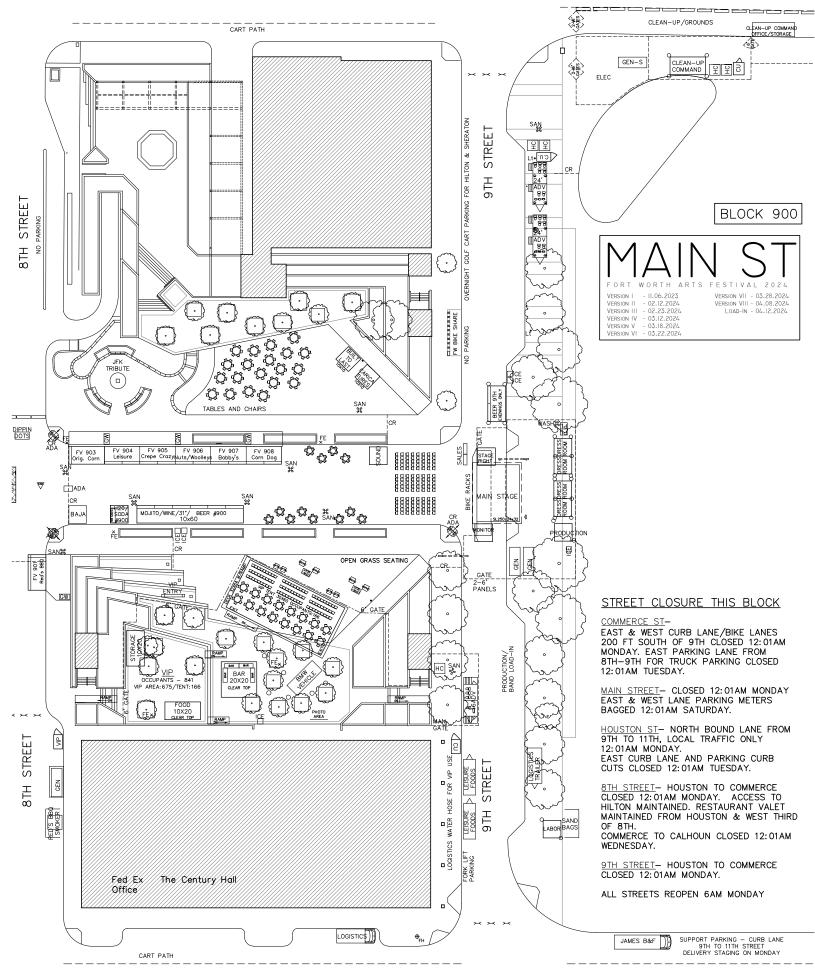
<u>ZTH STREET</u> NORTH & SOUTH PARKING LANES CLOSED 12:01AM TUESDAY. 2 CENTER LANES CLOSED 6:00PM THURSDAY UNTIL 6:00AM FRIDAY. CENTER LANES REOPEN 6:00AM FRIDAY UNTIL 6:00PM. FULL CLOSURE 6:00PM FRIDAY.

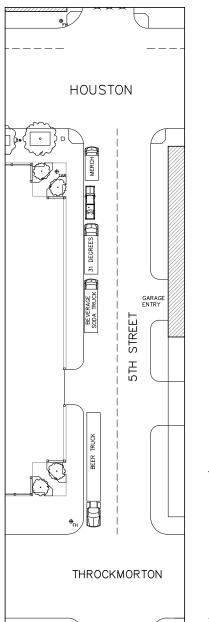
8TH_STREET- HOUSTON TO COMMERCE CLOSED 12:01AM MONDAY. ACCESS TO HILTON MAINTAINED. RESTAURANT VALET MAINTAINED FROM HOUSTON & WEST THIRD OF 8TH.

COMMERCE TO CALHOUN CLOSED 12:01AM WEDNESDAY.

COMMERCE

COMMERCE





HOUSTON TO TAYLOR SUPPORT PARKING



STREET CLOSURES HOUSTON TO THROCKMORTON:

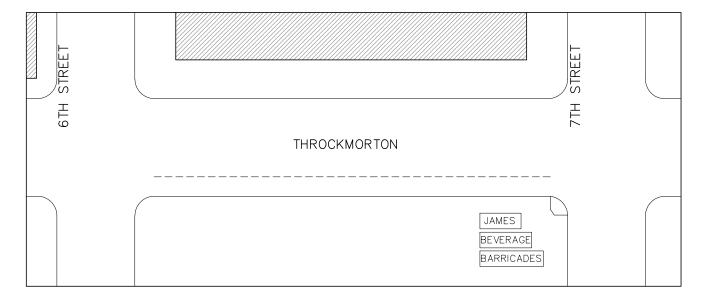
5TH STREET- NORTH 2 LANES CLOSED 12:01AM TUESDAY. TUESDAY 12:01AM BAG NORTH PARKING LANE METERS

 $\underline{\text{TTH STREET}}-$ NORTH & SOUTH CURB LANES CLOSED 12:01AM TUESDAY. TUESDAY TO FUNNEL TRAFFIC INTO 2 CENTER LANES

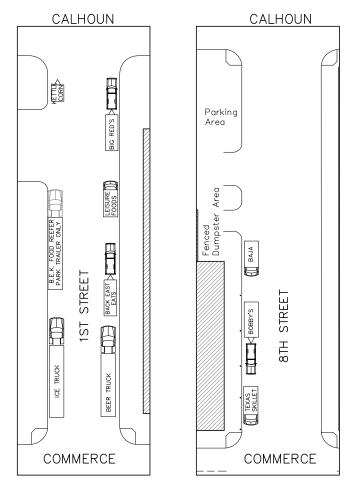
ALL STREETS REOPEN 6AM MONDAY

STREET CLOSURES

THROCKMORTON: CLOSE WEST TRAFFIC LANE FROM 6TH ST TO 7TH ST FOR BEVERAGE & BARRICADE ACCESS.



SUPPORT PARKING LOCATIONS EAST OF COMMERCE



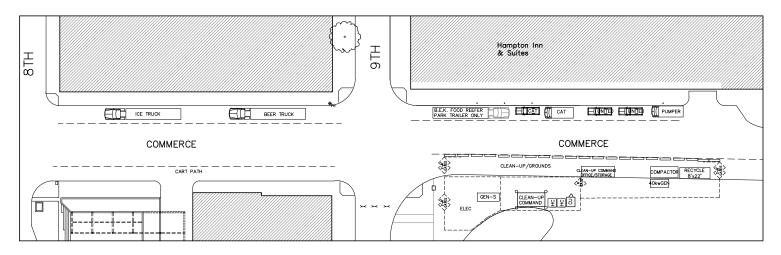
STREET CLOSURES THESE BLOCKS:

IST ST COMMERCE TO CALHOUN NORTH & SOUTH PARKING LANES CLOSED & METERS BAGGED 12: 01AM TUESDAY 8TH ST COMMERCE TO CALHOUN NORTH & SOUTH PARKING LANES CLOSED & METERS BAGGED 12:01AM WEDNESDAY

STREET CLOSURES THESE BLOCKS:

<u>9TH STREET</u>- HOUSTON TO COMMERCE CLOSED 12:01AM MONDAY.

COMMERCE SI- EAST PARKING/LOADING LANE FROM 8TH TO 9TH CLOSED 12:01AM WEDNESDAY3 EAST & WEST CURB LANE/BIKE LANES 200 FT SOUTH OF 9TH CLOSED 12:01AM MONDAY.





MAIN ST. Fort Worth Arts Festival, April 10-13, 2025 Street Closures – Submitted August 15, 2024

Monday, April 7, 2025, 12:01 a.m. through Monday, April 14, 2025, 6:00 a.m.

- Main Street from Weatherford to 3rd Street;
- Main Street from 4th Street to 9th Street;
- 8th Street from Houston to Main;
- 9th Street from Houston to Commerce;
- Houston Street north bound lane from 11th Street to 9th Street closed to all but localtraffic due to closure of 9th Street from Houston to Commerce;
- Commerce Street, bike/curb lanes on east and west side and west side sidewalk areas (pedestrian access open)to facilitate grounds clean-up operations, 200 feet south of 9th Street.

Tuesday, April 8, 2025, 12:01 a.m. through Monday, April 14, 2025, 6:00 a.m.

- 1st Street from Houston Street to Commerce Street;
- 1st Street from Commerce Street to Calhoun Street South and north parking lanes closed and parking meters bagged for truck parking;
- 2nd Street from Commerce Street to Calhoun Street South and north parking lanes closed and parking meters bagged for Festival support parking;
- 2nd Street from Houston to Commerce Access to Renaissance Worthington Hotel will be maintained from the Houston Street entrance;
- 3rd Street between Houston Street and Commerce Street Jewelry store access toloading zone remains open from Commerce Street;
- 4th Street from Houston to Commerce. Access to garage will be maintained fromCommerce Street;
- 5th Street from Houston Street to Commerce Street. All lanes are closed, valet parking for Embassy Suites Hotel will be contra-flowed onto 5th for operations; AC Hotel and Sinclair access will be maintained from Houston St;
- 5th Street from Houston Street to Throckmorton Street Close north traffic and parking lanes and bag parking meters for support parking. South lanes remain open;
- 6th Street from Houston Street to Commerce Street south curb and north curb lanes. Access to Ashton Hotel, Central parking Garage, Blackstone Hotel and Embassy Suites Hotel parking to be maintained;
- 7th Street from Throckmorton to Houston Street north and south curb lanes tapered to funnel traffic into center lanes. Two center lanes remain open;
- 7th Street from Houston Street to Commerce Street- north curb and south curb lanes. Two center traffic lanes remain open;
- 8th Street, north parking lane, Commerce to Calhoun Streets
- Commerce Street (west parking/loading lane) from Weatherford Street to 9th Street -Close west parking/loading/traffic lane and bag parking meters so it can be used as a golf cart lane;
- Commerce Street from Weatherford Street to 2nd Street, close additional full west traffic lane out to lane markings to facilitate loading/unloading. This closure will be in effect as necessary when load/ unload and golf cart traffic is heaviest as well as to provide a path around reserved parking for County Judge to avoid carts driving into traffic;
- Commerce Street from 9th Street to 8th Street close east traffic lane adjacent to Deco 929;
- Houston Street (east curb lane and recessed areas) from Weatherford Street to 9th Street Close curb lane and parking cutouts, post event no parking signs over loadingzones and bag meters so these spaces can be used as a golf cart lane;

• Throckmorton Street, west side, from 7th Street to 6th Street for load access into Fort Worth Club (through Tuesday, April 15, 6:00 a.m.)

Wednesday, April 9, 2025, 12:01 a.m. through Monday, April 14, 2025, 6:00 a.m.

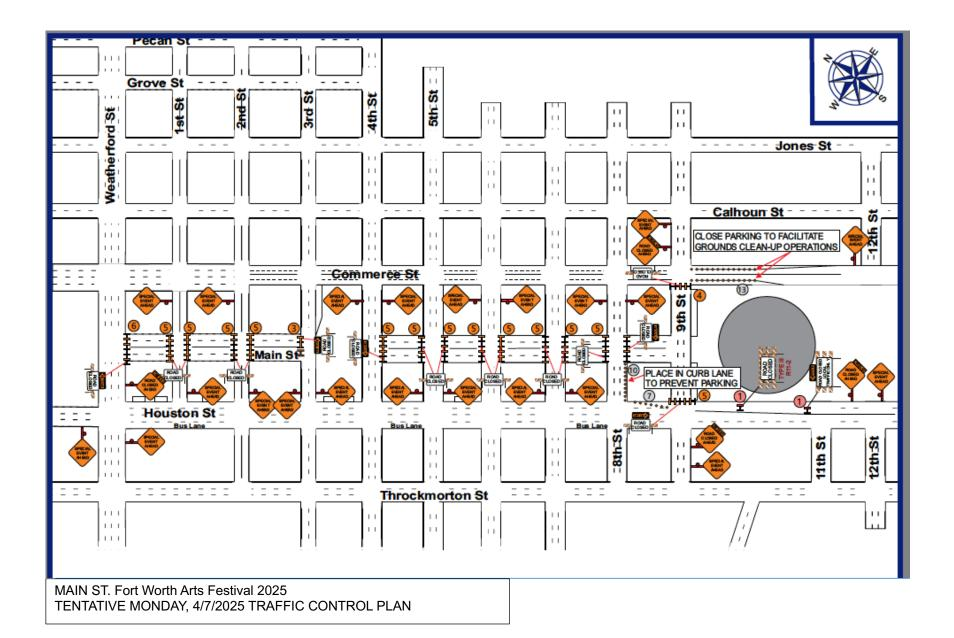
- Weatherford Street from Houston Street to Main Street - south side of Street, close parking lane and south traffic lane and bag parking meters for golf cart lane and load/unload area;
- Weatherford Street from Main to Commerce Street south side of Street, close parking lane and bag parking meters for golf cart lane and load/unload area;
- 6th Street from Houston Street to Commerce Street Two center lanes will be open all day Wednesday, April 9 and Thursday, April 10, and then close at 6 p.m. on Thursday, April 10. The lanes will re-open Friday, April 11 at 6 a.m. and then close again at 6 p.m. forthe duration of the event;
- 7th Street from Houston Street to Commerce Street Two center lanes will be open all day Wednesday, April 9 and Thursday, April 10, and then close at 6 p.m. on Thursday, April 10. The lanes will re-open Friday, April 11 at 6 a.m. and then close again at 6 p.m. forthe duration of the event;
- 8th Street from Houston Street to Commerce Street Access to Hilton Hotel will be maintained from Commerce and restaurant valet parking service will be maintained from Houston and utilizing the west third of 8th Street;
- Commerce Street from 9th Street 200 ft south close east and west curb lane;

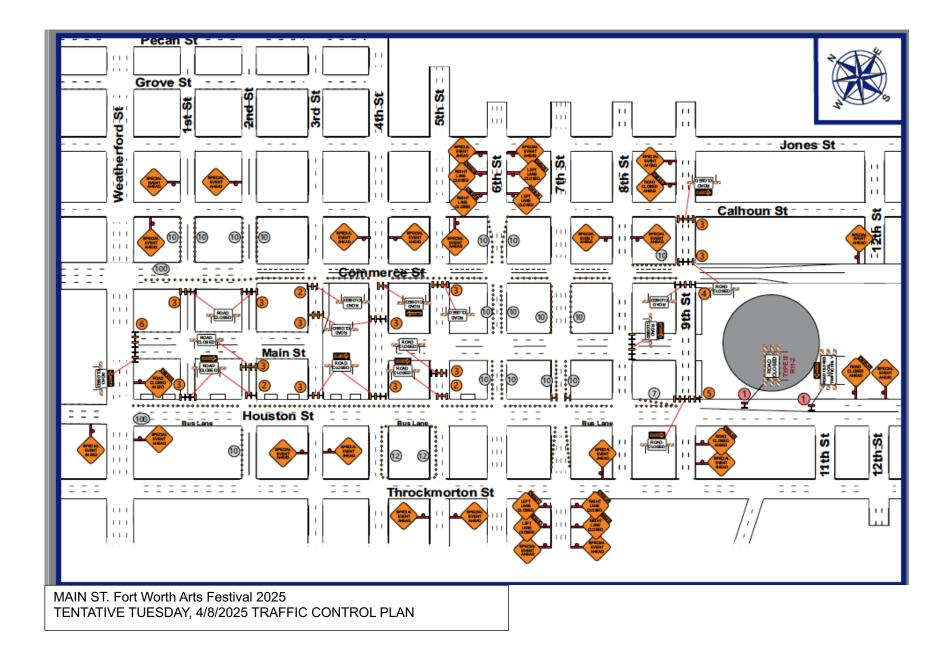
Thursday, April 10, 2025, 12:01 a.m. through Friday, April 11, 2025, 6:00 p.m.

- 6th Street from Houston Street to Commerce Street Two center lanes will be open until end of evening peak hours at 6 p.m. Street will re-open at 6 a.m. Friday, April 11 and then close at 6 p.m. for the duration of the event;
- 7th Street from Houston Street to Commerce Street Two center lanes will be open until end of evening peak hours at 6 p.m. Street will re-open at 6 a.m. Friday, April 11 andthen close at 6 p.m. for the duration of the event.

Friday, April 11, 2025, 6 p.m. through Monday, April 14, 2025, 6:00 a.m.: All street closures in effect.

- Commerce Street East Lane from 7th Street to 8th Street for support parking
- Main Street from Weatherford Street to 9th Street;
- 1st Street from Commerce Street to Houston Street;
- 2nd Street from Commerce Street to Houston Street;
- 3rd Street from Commerce Street to Houston Street;
- 4th Street from Commerce Street to Houston Street;
- 5th Street from Commerce Street to Houston Street, Embassy Suites valet maintained via contra-flow from Commerce Street, AC Hotel valet maintained via contra-flow fromHouston Street;
- 6th Street from Commerce Street to Houston Street, garage access maintained, Ashtonand Grace valet maintained via contra-flow from Houston Street;
- 7th Street from Commerce Street to Houston Street, Harper Hotel and Capital Grillevalet maintained via contra-flow from Houston Street;
- 8th Street from Commerce Street to Houston Street;
- 9th Street from Houston Street to Calhoun Street;
- Houston Street from 12th Street to 9th Street (local traffic only);
- Parking lanes on Weatherford Street, Commerce Street, Houston Street, 1st Street, 2nd Street, 4th Street, 5th Street and 8th Street as mentioned above.







TENTATIVE WEDNESDAY, 4/9/2025 TRAFFIC CONTROL PLAN



TENTATIVE THURSDAY, 4/10/2025 TRAFFIC CONTROL PLAN

